# RTTOV\_8\_7 Users Guide

Roger Saunders Met Office, Exeter, UK & Pascal Brunel MétéoFrance, CMS, Lannion, France

This documentation was developed within the context of the EUMETSAT Satellite Application Facility on Numerical Weather Prediction (NWP SAF), under the Cooperation Agreement dated 25 November 1998, between EUMETSAT and the Met Office, UK, by one or more partners within the NWP SAF. The partners in the NWP SAF are the Met Office, ECMWF, KNMI and Météo France.

Copyright 2005, EUMETSAT, All Rights Reserved.

	Change record				
Version	Date	Author / changed by	Remarks		
1.0	17/12/02	P. Brunel	Initial draft		
1.1	19/12/02	R. Saunders	Comments/changes added		
1.2	12/02/03	P. Brunel	For RTTOV7.2 release		
1.3	09/02/04	R. Saunders	Update for RTTOV-8 release to beta testers		
1.4	06/05/04	R. Saunders	Updated again after beta testers comments		
1.5	02/07/04	R. Saunders	Updated after DRI and RT development meeting		
1.6	17/08/04	R.Saunders	Final update before release DRI actions in yellow		
1.7	02/11/04	R. Saunders	Version for release included known bugs section+ ECMWF		
			changes+refer to model release version		
1.8	14/06/05	R. Saunders	Corrected Table 3.		
1.9	17/11/05	R. Saunders	Updated for version 8-7 release		

#### 1. Introduction and Scope

This document gives an overview of the RTTOV\_8\_7 fast radiative transfer model (in sec 2), the differences from RTTOV-7 (in sec 3), how to install the RTTOV\_8\_7 fast radiative transfer model code on a UNIX/LINUX platform and run it (sec 4) and how to apply it to the users particular application (sec 5). The procedure for reporting bugs or making comments to the NWP SAF is given in sec 6. Finally a frequently asked questions (FAQ) section is provided at section 7. If you want to order a copy of the RTTOV\_8\_7 code send an email to <u>mailto:nwpsaf@metoffice.gov.uk</u> requesting a copy of the code. You will need to sign a RTTOV\_8\_7 licence form before you are given access to the code.

The old RTTOV-6 code is still available in FORTRAN-90 or FORTRAN-77 but will no longer be upgraded for new instruments. The old RTTOV-7 code is still available (but not in FORTRAN-77) and will not provide all the capability of RTTOV\_8\_7. Bugs reported with RTTOV-6/7 will continue to be announced and users informed of fixes on the RTTOV web pages and email lists. Coefficient files for RTTOV-6/7 will continue to be made available from the NWP-SAF web site. The RTTOV-7 code took part in the Garand fast model intercomparison (see Garand et. al. 2001 for details) and has been distributed to over 50 users worldwide. RTTOV\_8\_7 is a complete rewrite of RTTOV-7 using the FORTRAN-90 features.

The RTTOV\_8\_7 scientific and validation report describes or gives links to the scientific basis of the model and also describes in more details any new scientific changes made. It documents the test results carried out on the new code before delivery. The most up to date versions of these reports, including this users guide, can be viewed at the NWP-SAF web site: <u>http://www.metoffice.gov.uk/research/interproj/nwpsaf/rtm/</u> in pdf format on the RTTOV\_8\_7 page.

#### 2. Overview of RTTOV\_8\_7 and limitations

This section gives a brief overview of the RTTOV\_8\_7 model and its limitations. More details can be found in the references given in this section. RTTOV\_8\_7 is a development of the fast radiative transfer model for TOVS, RTTOV, originally developed at ECMWF in the early 90's (Eyre, 1991) for TOVS. Subsequently the original code has gone through several developments (e.g. Saunders et. al., 1999; Matricardi et. al., 2001), more recently within the EUMETSAT NWP Satellite Application Facility (SAF), of which RTTOV\_8\_7 is the latest version. The model allows rapid simulations (~1 ms for 40 channel ATOVS on a HP workstation) of radiances for satellite infrared or microwave nadir scanning radiometers given an atmospheric profile of temperature, variable gas concentrations, cloud and surface properties, referred to as the state vector. The only mandatory variable gas for RTTOV\_8\_7 is water vapour, and optionally ozone and carbon dioxide can be variable with all other constituents assumed to be constant. The state vector for RTTOV\_8\_7 is given in Annex L. Not all parameters have to be supplied as actual values. RTTOV\_8\_7 can accept state vectors on any set of pressure levels *but* the coefficients in the initial release are supplied for the 43 pressure levels defined in Table 1. To work on other pressure levels coefficients will be generated with their own transmittances on the required levels.

Currently the spectral range of the RTTOV\_8\_7 model is  $3-20\mu m (500 - 3000 \text{ cm}^{-1})$  in the infrared governed by the range of the GENLN2 line-by-line dataset on which it is based. In the microwave the frequency range from 10 - 200 GHz is covered using the Liebe-89 MPM line-by-line model. The full list of currently supported platforms and sensors is given in Tables 2 and 3, although this list will be updated as new sensors are launched or as improved line-by-line model data are generated. Updated coefficient files will be made available from the RTTOV pages on the NWP SAF web site.

An important feature of the RTTOV model is that it not only computes the forward (or direct) radiative transfer calculation but also the gradient of the radiances with respect to the state vector variables for the input state vector values. Given a state vector,  $\mathbf{x}$ , a radiance vector,  $\mathbf{y}$ , is computed:

$$\mathbf{y} = H(\mathbf{x}) \tag{1}$$

where H is the radiative transfer model (also referred to as the observation operator).

Level	Pressure	Tmax	Tmin	Qmax	Qmin	O₃max	O₃min	O <sub>3</sub> Ref
number	(hPa)	deg K	degK	Kg/Kg	Kg/Kg	Kg/Kg	Kg/Kg	Kg/Kg
1	0.1	335.5	162.0	4.38E-05	1.20E-06	1.63E-05	7.00E-07	9.69E-06
2	0.3	335.8	173.1	4.65E-05	1.20E-06	1.69E-05	1.00E-06	1.00E-05
3	0.7	352.8	168.9	4.61E-05	1.20E-06	1.70E-05	2.10E-06	1.01E-05
4	1.4	354.4	160.9	4.51E-05	1.20E-06	1.71E-05	2.11E-06	1.02E-05
5	2.6	349.4	160.5	4.29E-05	1.20E-06	1.71E-05	2.11E-06	1.02E-05
6	4.4	328.8	160.3	4.26E-05	1.20E-06	1.71E-05	2.11E-06	1.02E-05
7	7.0	321.4	158.5	4.36E-05	1.20E-06	1.71E-05	2.11E-06	1.02E-05
8	10.4	300.3	154.7	4.35E-05	1.20E-06	1.71E-05	2.11E-06	1.02E-05
9	14.8	295.0	154.9	4.01E-05	1.20E-06	1.72E-05	2.11E-06	1.01E-05
10	20.4	289.0	151.1	4.03E-05	1.20E-06	1.61E-05	2.11E-06	9.36E-06
11	27.3	286.5	151.2	4.18E-05	1.20E-06	1.60E-05	2.03E-06	8.10E-06
12	35.5	285.3	151.6	3.62E-05	1.20E-06	1.14E-05	8.33E-07	6.72E-06
13	45.3	284.2	152.5	3.43E-05	1.20E-06	1.11E-05	5.49E-07	5.19E-06
14	56.7	283.8	154.2	3.33E-05	1.20E-06	9.82E-06	2.85E-07	3.72E-06
15	70.0	282.7	155.7	3.23E-05	1.20E-06	6.46E-06		2.58E-06
16	85.2	282.7	153.9	3.01E-05	1.20E-06	5.31E-06	1.71E-07	1.72E-06
17	102.1	281.5	151.5	2.90E-05	1.20E-06	4.10E-06	6.96E-08	1.19E-06
18	122.0	280.1	156.7	3.58E-05	1.20E-06	3.63E-06	1.18E-08	8.45E-07
19	143.8	278.6	157.4	8.61E-05	1.20E-06	3.06E-06	1.03E-08	6.50E-07
20	168.0	278.8	159.7	1.64E-03	1.20E-06	2.24E-06	8.72E-09	5.27E-07
21	194.4	280.1	163.2	2.79E-03	1.20E-06	1.64E-06	7.43E-09	4.13E-07
22	222.9	282.3	165.3	4.44E-03	1.20E-06	1.47E-06	7.14E-09	3.03E-07
23	253.7	285.3	166.7	7.64E-03	1.20E-06	1.09E-06		
24	286.6	288.7	167.6	1.12E-02	1.20E-06	7.60E-07	1.16E-08	1.56E-07
25	321.5	294.0	170.6	1.68E-02	1.20E-06	5.90E-07	1.59E-08	1.23E-07
26	358.3	300.5	174.2	2.54E-02	1.20E-06	3.83E-07	7.94E-09	1.08E-07
27	396.8	306.4	175.3	3.62E-02	1.20E-06	3.13E-07	1.13E-08	1.01E-07
28	437.0	312.2	178.8	5.00E-02	1.20E-06	2.45E-07	6.58E-09	9.60E-08
29	478.5	317.2	182.1	6.50E-02	1.95E-06	2.34E-07	6.24E-09	9.17E-08
30	521.5	321.1	185.0	7.75E-02	4.51E-06	2.31E-07	4.95E-09	
31	565.5	325.2	187.8	8.95E-02	1.04E-05	2.13E-07	2.76E-09	
32	610.6	328.2	190.3	1.05E-01	1.29E-05	2.01E-07	2.41E-09	
33	656.4	333.0	192.8	1.24E-01	1.42E-05	2.07E-07	2.27E-09	7.78E-08
34	702.7	336.8	195.4	1.41E-01	1.71E-05	2.21E-07	2.07E-09	7.57E-08
35	749.1	340.7	197.1	1.59E-01	3.63E-05	1.87E-07		
36	795.1	344.4	198.4	1.78E-01	5.34E-05	1.91E-07	7.24E-10	6.63E-08
37	840.0	348.0	199.0	2.00E-01	6.42E-05	1.81E-07	7.24E-10	6.16E-08
38	882.8	350.3	197.5	2.14E-01	6.68E-05	1.73E-07	8.10E-10	5.68E-08
39	922.5	352.2	195.5	2.40E-01	6.57E-05	1.68E-07	8.10E-10	5.21E-08
40	957.4	354.7	188.2	2.70E-01	6.57E-05	1.65E-07	8.10E-10	4.79E-08
41	985.9	356.6	155.0	2.79E-01	6.57E-05	1.63E-07	8.10E-10	4.44E-08
42	1005.4	357.9	135.0	2.82E-01	6.57E-05	1.62E-07	8.10E-10	4.20E-08
43	1013.3	385.9	135.0	2.84E-01	6.57E-05	1.62E-07	8.10E-10	4.10E-08

Table 1 Pressure levels adopted for RTTOV-7 coefficient profile limits within which the transmittance calculations are valid. The default ozone profile is also given in the right hand column. The levels and limits will change when the newer RTTOV\_8\_7 coefficient files are released.

Platform	RTTOV id	Sat id range		
NOAA¶	1	1 to 18		
DMSP	2	8 to 16		
Meteosat	3	5 to 7		
GOES	4	8 to 12		
GMS	5	5		
FY-2	6	2 to 3		
TRMM	7	1		
ERS	8	1 to 2		
EOS	9	1 to 2		
METOP	10	1 to 3		
ENVISAT	11	1		
MSG	12	1 to 2		
FY-1	13	3		
ADEOS	14	1 to 2		
MTSAT	15	1		
CORIOLIS	16	1		
¶ Includes TIROS-N				

Table 2. Platforms supported by RTTOV\_8\_7 as at 17 Nov 2005 in normal text. Platforms in italics are not yet supported by RTTOV\_8\_7 but soon will be.

The Jacobian matrix **H** gives the change in radiance  $\delta y$  for a change in any element of the state vector  $\delta x$  assuming a linear relationship about a given atmospheric state  $x_0$ :

$$\delta \mathbf{y} = \mathbf{H}(\mathbf{x}_0) \delta \mathbf{x} \tag{2}$$

The elements of **H** contain the partial derivatives  $\partial \mathbf{y}_i \partial \mathbf{x}_j$  where the subscript *i* refers to channel number and *j* to position in state vector. The Jacobian gives the top of atmosphere radiance change for each channel from *each level* in the profile given a unit perturbation at any level of the profile vectors or in any of the surface/cloud parameters. It shows clearly, for a given profile, which levels in the atmosphere are most sensitive to changes in temperature and variable gas concentrations for each channel. *RTTOV\_K* (and its associated subroutines ending in *K*) compute the **H**( $\mathbf{x}_0$ ) matrix for each input profile.

It is not always necessary to store and access the full Jacobian matrix **H** and so the *RTTOV* package has routines to only output the *tangent linear* values  $\delta y$ , the change in top of atmosphere radiances, for a given change in atmospheric profile,  $\delta x$ , about an initial atmospheric state  $x_0$ . The tangent linear routines all have *TL* as an ending. Conversely the adjoint routines (ending in *AD*) compute the change in the gradient of any scalar quantity with respect to the atmospheric state,  $x_0$ , given a change in the gradient of that quantity with respect to the radiances, **y**. These routines are normally used as part of the variational assimilation of radiances. For users only interested in the forward model the *TL/AD/K* routines are not required.

Sensor	RTTOV id	Sensor Channel #	RTTOV-7 Channel #	RTTOV-8 Channel #
HIRS	0	1 to 19	1 to 19	1 to 19
MSU	1	1 to 4	1 to 4	1 to 4
SSU	2	1 to 3	1 to 3	1 to 3
AMSU-A	3	1 to 15	1 to 15	1 to 15
AMSU-B	4	1 to 5	1 to 5	1 to 5
AVHRR	5	3b to 5	1 to 3	1 to 3
SSMI	6	1 to 7	1 to 7	1 to 4
VTPR1	7	1 to 8	1 to 8	1 to 8
VTPR2	8	1 to 8	1 to 8	1 to 8
TMI	9	1 to 9	1 to 5	1 to 9
SSMIS	10	1 to 24*	1 to 24*	1 to 21
AIRS	11	1 to 2378	1 to 2378	1 to 2378
HSB	12	1 to 4	1 to 4	1 to 4
MODIS	13	1 to 17	1 to 17	1 to 17
ATSR	14	1 to 3	1 to 3	1 to 3
MHS	15	1 to 5	1 to 5	1 to 5
IASI	16	1 to 8461	N/A	1 to 8461
AMSR	17	1 to 14	1 to 14	1 to 7
MVIRI	20	1 to 2	1 to 2	1 to 2
SEVIRI	21	4 to 11	1 to 8	1 to 8
GOES-Imager	22	1 to 4	1 to 4	1 to 4
GOES-Sounder	23	1 to 18	1 to 18	1 to 18
GMS/MTSAT imager	24	1 to 4	1 to 4	1 to 4
FY2-VISSR	25	1 to 2	1 to 2	1 to 2
FY1-MVISR	26	1 to 3	1 to 3	1 to 3
CriS	27	TBD	N/A	TBD
CMISS	28	TBD	N/A	TBD
VIIRS	29	TBD	N/A	TBD
WINDSAT	30	1 to 10	N/A	1 to 5

\*channels 19-21 are not simulated accurately

# Table 3. Instruments supported by RTTOV\_8\_7 as at 17 Nov 2005. Sensors in italics are not yet supported by RTTOV\_8\_7 but soon will be.

The model can simulate both clear sky radiances and cloudy radiances. It uses an approximate form of the atmospheric radiative transfer (RT) equation. The top of the atmosphere upwelling radiance,  $L(v,\theta)$ , at a frequency v and viewing angle  $\theta$  from zenith at the surface, neglecting scattering effects, is written as:

$$L(v,\theta) = (1-N)L^{Clr}(v,\theta) + NL^{Cld}(v,\theta)$$
(3)

where  $L^{Clr}(\mathbf{v}, \theta)$  and  $L^{Cld}(\mathbf{v}, \theta)$  are the clear sky and fully cloudy top of atmosphere upwelling radiances and N is the fractional cloud cover.

**NWP SAF** 

#### 2.1 Simulation of clear air radiances

If *N*, the cloud cover parameter is set to zero and the LWP path profile vector is set to zero both the infrared and microwave radiances computed are for clear air with the second right hand term of equation 3 being zero.  $L^{Clr}(v,\theta)$  can be written as:

$$L^{Clr}(\nu,\theta) = \tau_s(\nu,\theta) \varepsilon_s(\nu,\theta) B(\nu,T_s) + \int_{\tau_s}^{l} B(\nu,T) d\tau + (1 - \varepsilon_s(\nu,\theta)) \tau_s^2(\nu,\theta) \int_{\tau_s}^{l} \frac{B(\nu,T)}{\tau^2} d\tau$$
(4)

where  $\tau_s$  is the surface to space transmittance,  $\varepsilon_s$  is the surface emissivity and B(v,T) is the Planck function for a frequency v and temperature T. The transmittances,  $\tau$ , are computed by means of a linear regression in optical depth based on variables from the input profile vector as described in Matricardi et. al. (2001) for RTTOV-7 predictors and Matricardi et. al. (2003) for RTTOV\_8\_7 predictors. The code supports either set of predictors with the selection being made according to the coefficient file supplied. More details are given in the RTTOV\_8\_7 science and validation plan.

To compute  $\varepsilon_s$  over water there are fast surface emissivity routines for both the infrared, ISEM, (Sherlock, 1999) and for the microwave, FASTEM-1 (English and Hewison, 1998) which is no longer supported for RTTOV\_8\_7 (but still works) or FASTEM-2 (DeBlonde and English, 2001) or FASTEM-3 (see RTTOV\_8\_7 science and validation report). These models all compute a surface emissivity for the channel of interest at the given viewing angle  $\theta$ . Note that using FASTEM requires the surface wind-speed to be provided in the state vector. Over the land and sea-ice surfaces only approximate default values are provided for the surface emissivity in both the infrared and microwave (see refs above for details and Table 4). The user also has the option of providing their own estimate of surface emissivity to the model if desired (see Table 4 for input options). Note that in contrast to RTTOV-7 the coefficient file supplied defines whether FASTEM-2 or 3 is used.

calcemiss	RTTOV coeff file version	Input E	Forward Output ε	Tangent Linear Output $\partial \epsilon$
			INFRARED	CHANNELS
true	7 or 8	0	Land=0.98/sea-ice=0.99/	$\partial \epsilon$ about 0.98/0.99/ $\epsilon_{\rm ISEM}$
			sea= $\varepsilon_{\text{ISEM}}$	
false	7 or 8	ε <sub>user</sub>	$\boldsymbol{\epsilon}_{\mathrm{user}}$	$\partial \varepsilon$ about $\varepsilon_{user}$
			MICROWAVE	E CHANNELS
true	7	0	Land/sea-ice computed from	Land/sea-ice $\partial \varepsilon$ , about
			coeffs in	$\epsilon_{\text{FASTEM1}}$
			prof % skin % fastem(1:5)	sea $\partial \epsilon$ , computed from
			sea= $\varepsilon_{\text{FASTEM1}}$	$\partial u, \partial v, \partial sst about \epsilon_{FASTEM1}$
true	7	-1	Land/sea-ice computed from	Land/sea-ice $\partial \epsilon$ about $\epsilon_{\text{FASTEM2}}$
			coefs in	sea $\partial \varepsilon$ , computed from
			prof % skin % fastem(1:5)	$\partial u, \partial v, \partial sst about \varepsilon_{FASTEM2}$
			sea= $\varepsilon_{\text{FASTEM2}}$	
true	8	0	Land/sea-ice computed from	Land/sea-ice $\partial \epsilon$ about $\epsilon_{\text{FASTEM3}}$
			coefs in	sea $\partial \varepsilon$ , computed from
			<pre>prof % skin % fastem(1:5)</pre>	$\partial u, \partial v, \partial sst about \epsilon_{FASTEM3}$
			sea= $\varepsilon_{\text{FASTEM3}}$	
false	7 or 8	ε <sub>user</sub>	ε <sub>user</sub>	$\partial \varepsilon$ about $\varepsilon_{user}$

Table 4. Input and output values of  $\varepsilon$  and  $\partial \varepsilon$  arrays for infrared and microwave channels for forwardand gradient surface emissivity routines

#### 2.2 Simulation of cloudy radiances

Assuming black, opaque clouds at a single level the simulation of cloud affected radiances  $L^{Cld}(v,\theta)$  is defined as:

$$L^{Cld}(\nu, \theta) = \tau_{Cld}(\nu, \theta) B(\nu, T_{Cld}) + \int_{\tau_{Cld}}^{l} B(\nu, T) d\tau$$
(5)

where  $\tau_{Cld}$  (v, $\theta$ ) is the cloud top to space transmittance and  $T_{Cld}$  the cloud top temperature, the emissivity of the cloud top is assumed to be unity which is a tolerable assumption for optically thick water cloud at infrared radiances but not valid for optically thin cloud and all cloud at microwave frequencies.

For microwave frequencies the liquid water profile can be supplied in the profile array as cloud liquid water concentration in units of kg/kg. Only layers from the surface to the level *mwcldtop* set in the *rttov\_const.F90* file (see below) are taken into account in the computation. The default value set is for a level at 321 hPa. For cloud water drops scattering is assumed to be negligible below 200 GHz and so it follows that the extinction per unit mass is independent of radius and thus the sensitivity of changes in optical depth to changes in liquid water mass is independent of the drop-size distribution. This allows a calculation of the optical depth if an assumed dependence of the permittivity of the liquid water with temperature is assumed. Ice extinction is assumed to be zero so the input cloud water profile is all assumed to be liquid. Scattering becomes important for ice crystals above 100GHz. If the variable *profiles(1) % clw\_data* is set to false the liquid water path transmittance calculation is not performed regardless of the input profile which reduces execution time of the model.

For the standard RTTOV model at infrared frequencies clouds are assumed to be at one level, have unit emissivity and a top at a fixed cloud top pressure with a fractional coverage for each input profile. The outputs of *RTTOV* can be used however to simulate a more realistic multilevel infrared and microwave cloudy radiance and the *RTTOV\_CLD* routines supplied with RTTOV\_8\_7 provide this capability. *RTTOVCLD* and its associated TL/K/AD routines take a profile input on 43 levels for the normal state variables in and the gaseous transmittances are computed on the 43 levels. In addition *RTTOVCLD* also takes a profile of temperature, cloud cover, cloud liquid water (kg/kg) and cloud ice water (kg/kg) on user defined model pressure levels and computes infrared and/or cloudy radiances for multilevel and multiphase cloud fields. The clear and cloudy radiative transfer computation is done on the user defined model levels in *RTTOV\_CLD*. The advantage of using this method for computing cloudy microwave radiances is there is no interpolation to the RTTOV levels for the cloudy radiance computations and there is a consistent random-overlap scheme with the infrared. More details are given in Chevallier *et. al.* (2001) and the RTTOV\_8\_7 science and validation plan for this enhancement of *RTTOV*. Note that the values assumed for the infrared cloud optical properties have changed in RTTOV\_8\_7 from RTTOV-7 to be more realistic and the user can select various assumptions for the ice cloud microphysics as given in Table 5.

RTTOV_8_7 variable	Parameter	Reference
kradip=0	Ice crystal type	Hexagonal columns
kradip=1	Ice crystal type	Crystal Aggregates
kice=0	Ice effective diameter scheme	Ou and Liou (1995)
kice=1	Ice effective diameter scheme	Wyser (1998)
kice=2	Ice effective diameter scheme	Boudala et al. (2002)
kice=3	Ice effective diameter scheme	McFarquhar (2003)

Table 5. Options for ice crystal parametrisations in RTTOV\_8\_7

**NWP SAF** 

In the same way as *RTTOV\_CLD* provides additional routines to compute cloudy radiances RTTOV\_8\_7 also has a set of routines to compute scattering effects from hydrometeors at microwave frequencies using the delta-Eddington approximation. This is the *RTTOV\_SCATT* code which calls RTTOV\_8\_7 for the clear air part but adds the scattering effects from water droplets in the profile. This can be used for simulating rain affected microwave radiances. The input profiles are the same as for *RTTOV\_CLD*. More details on the methodology are provided in the RTTOV\_8\_7 science and validation report. Note that an additional coefficient file is required when running *RTTOV\_SCATT* as indicated in the script *test\_rttovscatt.ksh* for the mie table values (e.g. for SSM/I it is *mietable\_dmsp\_ssmi.dat*). Coefficient files for microwave sensors not supplied in the tar file will be provided on the RTTOV\_8\_7 web page for download.

#### 2.3 Current limitations of RTTOV\_8\_7

There are a number of limitations of RTTOV\_8\_7 the user should be aware of. Some are fundamental and some are not. The main ones are listed here:

- RTTOV\_8\_7 only simulates top of atmosphere radiances from a nadir or off-nadir view which intersects with the Earth's surface (i.e. no limb paths).
- RTTOV\_8\_7 does not include any reflected solar component (e.g. to simulate sunglint).
- RTTOV\_8\_7 only allows for water vapour, ozone and carbon dioxide to be variable gases with all others included in the mixed gases transmittance calculation.
- RTTOV\_8\_7 with coefficients as supplied can only provide simulations with a 43 level profile as input on the defined pressure levels in Table 1. However it is planned to make available coefficient files for the advanced IR sounders on more levels a few months after the initial release of RTTOV\_8\_7.
- RTTOV\_8\_7 can only simulate radiances for instruments for which a coefficient file has been generated. The instruments currently supported are listed in Table 3.
- The accuracy of simulations for very broad channels (e.g. SEVIRI channel 4 at 3.9 microns) is poor with significant biases noted (~1-2K) (e.g. see Brunel and Turner, 2003). This is the case for all versions of RTTOV. A work around is to use planck weighted coefficient files which are available from the RTTOV-8 web site.
- RTTOV\_8\_7 does not include the variation of the zeeman effect with magnetic field strength for the high peaking AMSU-A and SSMIS channels. Only a constant correction factor is included.

# 3. Changes from RTTOV-7

There are a number of important changes from RTTOV-7 which are listed below so the user is aware of them. Note that old RTTOV-7 coefficient files are still valid to work with RTTOV\_8\_7 code.

- The code is completely rewritten so that passing of variables is now achieved through structures and all the arrays are allocatable to be more efficient in terms of memory usage. See annex L for the definitions of the structures.
- There are more index arrays which need to be passed into the RTTOV routines to take account of the polarisation of the microwave channels. These need care in setting up, although routines are provided to help the user. Section 5.2 describes this aspect in more detail.
- The required units for water vapour and ozone profile concentrations for input to RTTOV\_8\_7 are changed from kg/kg to ppmv. Variables in the code are defined to allow the user to convert (see *rttov\_const.F90*) and routines *rttov\_q2v.F90* and *rttov\_v2q.F90* are supplied with the code.
- The ozone and cloud liquid water profiles are now optional and are activated with logical flags (e.g. *profiles%ozone\_data*)
- Optionally a CO<sub>2</sub> profile can now be provided.
- The number of levels for the input profile is now variable and defined by the coefficient file. Initially 43L profiles (as for RTTOV-7) will remain the standard for the coefficient files supplied but later coefficients on more levels are planned.
- The optical depth prediction can be either as in RTTOV-7 (for backward compatibility) or using new predictors which separates out the water vapour line and continuum absorption. As for the levels the coefficient file supplied provides the selection of predictors.
- The selection of whether the surface emissivity is computed internally or not is now via a logical *calcemiss* and this can be selected for each input channel. If *calcemiss* is .false. the value input is used.
- There is an improved version of the microwave sea surface emissivity model FASTEM-3 but FASTEM-2 and FASTEM-1 can still be invoked (the latter is not supported).

- The selection of FASTEM-2 or FASTEM-3 is now driven by the coefficient file supplied not the input emissivity value as for RTTOV-7. However the selection of FASTEM-1 or FASTEM-2 is still as for RTTOV-7 using an old FASTEM-2 coefficient file and assigning the input to 0 or -1.
- If the internal emissivity model is invoked the microwave emissivity values returned are different from RTTOV-7.
- The code now allows simulations of polarimetric radiometers such as WINDSAT.
- There are changes to the infrared cloud optical properties in the RTTOV\_CLD programme to improve the cloudy IR simulations and the option of choosing different parameterisations.
- A new wrapper programme RTTOV\_SCATT has been developed to allow the simulation of rain affected microwave radiances.

It should be noted that for those RTTOV-7 users who want to use the new RTTOV\_8\_7 code but do not want to change their code interfaces to RTTOV some subroutines are provided to allow RTTOV\_8\_7 to be called from an RTTOV-7 like interface. However this is only for a limited set of options for the forward model only. More details in Annex K.

### 4. FORTRAN-90 UNIX/LINUX installation instructions

RTTOV\_8\_7 is designed for UNIX/Linux systems. The software is now successfully tested on SUN, HP, SGI, Linux PC, Cray T3E and Fujitsu VPP systems and for a range of compilers listed in the Makefile supplied.

The following system components are needed before running RTTOV\_8\_7:

- \* UNIX or Linux operating system
- \* Fortran 90 compiler
- \* make utilities
- \* gzip and gunzip
- \* about 100 MByte of free disk space (160 MByte if you require AIRS coefficient files)

Some basic information on installing the RTTOV\_8\_7 Fortran 90 code in a UNIX or LINUX environment follows. This assumes the code is obtained as a compressed unix tar file via ftp or on CD-ROM from ECMWF Data Services. The file name should be *rttov85.tar.gz* and be copied to your 'top' RTTOV directory (e.g. ~*user/rttov85*) from which subdirectories will be created. Text in *italics* refers to specific commands to execute during the installation or file names.

#### 4.1 Unpacking the code

First uncompress the tar file: *gunzip rttov87.tar.gz* 

and expand it: tar -xvf rttov87.tar

The following subdirectories are created and contain:

- *src* Fortran source code + make files for a variety of platforms
- *scripts* Unix test scripts for running test programs
- *data* Associated input data files required for testing
- *rtcoef\_rttov7* RTTOV-7 FASTEM-1/2 coefficient files for most sensors supported (see below)
- rtcoef\_rttov8 RTTOV-8 coefficient files for FASTEM-3, rttov-8 predictors
- *rtcoef\_scatt* RTTOV-8 scattering coeffs
- *test* Output of test programs run on user's machine
- *reftest* Output of test programs run by NWP SAF
- *reftest\_rttov8* Output of RTTOV-8 predictor tests run by NWP SAF
- *docs* Documentation

There is also *readme.txt* file in the main directory which defines the RTTOV version number, creation date and contents of the tar file.

Note that to reduce the size of the tar file the AIRS coefficient files and scattering coefficient files are not included but can be downloaded from the RTTOV-7/8 web pages if required. Also new coefficient files with RTTOV-8 predictors

**NWP SAF** 

for more sensors and more FASTEM-3 coefficients will be made available on the RTTOV-8 web page in time. Bug fixes announced will also be on the web site along with corrected code to replace the module provided in the tar file.

#### 4.2 Compiling the code

The code must be compiled with a Fortran-90 compiler. Note there are C-style pre-processor options for the compilation of the routines. First go to the source code directory:

cd src

The fortran-90 code consists of subroutines, interfaces and modules and 3 top level test programs (*tstrad.F90*, *rttovcld\_test.F90*, *rttovscatt\_test.F90*) in *src* for complete testing of the RTTOV, RTTOV\_CLD and RTTOV\_SCATT subroutines. The first step is to compile the code and make an executable using the makefiles supplied. Edit the file called *Makefile* in *src* so that the F90 compiler options match those available on your machine. Note that for *rttovscatt\_test.F90* there is a F77 routine *lapack.f* used in the test program so you also need to set a F77 compiler option if you require the scattering code to be compiled. A selection of compiler flags for different platforms are included so if you are running using one of these compilers you should be able to just uncomment the relevant section. Once this is done you can run the makefile. Note there is no longer a need to compile the code as double precision as the *parkind* module controls this. In that module single precision is achieved by defining *JPRB* to be the same as *JPRM*. There are various options for running the makefile:

You can either specifically give options in command line (e.g. *make* FC=frt FFLAGS='-Am -O3 - M.) or remove the comment '#' in the file from the definitions you want to use on your machine. If the makefile is executed with options they will be passed along to the other make files. You can run make like "*make basic*" to just compile the part of the code for clear air RTTOV (most users) or "*make all*" to compile all the code. The full options are:

• make basic (default): compile classical RTTOV code

- make cld: compile cloud code with input cloud profile
- *make scat: compile scattering code*
- make all: compile all the code

With luck the code will compile and produce an executable *tstrad.out* for the basic RTTOV tests, and/or optionally *rttovcld\_test.out* for the RTTOVCLD tests and *rttovscatt\_test.out* for the RTTOVSCATT tests. The Makefile should move these executable files to the *scripts* subdirectory.

If the compilation was not successful then either edit the makefile again until it does or if all else fails compile the code manually as follows. Note you must first compile the modules then the subroutines and program:

Step 1: f90 -c -your flags all modules (see Makefile\_lib) Step 2: f90 -c -your flags tstrad.F90 + subroutines (See Makefile\_lib) Step 3: f90 -o tstrad.out \*.o

This should produce an executable file *tstrad.out* in your *src* directory which you should then move to your *scripts* directory as *tstrad.out*. This only provides code to test the RTTOV routines and not the RTTOV\_CLD or RTTOV\_SCATT routines. If you want to test the cloudy/scatt routines also restart from step 2 and *rm -f tstrad.o* and recompile *rttovcld\_test.F90* or *rttovscatt\_test.F90* in place of *tstrad.F90*. If on the other hand there were compiler errors reported when compiling the code please report these back to the NWP SAF (see section 7).

#### 4.3 Running the test code

There are test scripts for running the executables (*tstrad.out* etc) which are in the *scripts* directory. The controlling script is *test\_fwd.ksh* for testing the forward model for all sensors and *test\_full.ksh* for testing the tangent linear, adjoint and K codes. If you only want to use the code in forward mode and/or for 1 instrument or clear air you may wish to reduce the number of test scripts called in *test\_fwd.ksh* to just test for your particular application by commenting out calls to some of the sensor tests. You don't need to run *test\_full.ksh* if you are not interested in running the TL/AD/K codes. Note that there are tests for the AIRS instrument included but not invoked in the scripts as you will need to download the AIRS coefficient file first. If you want to run AIRS simulations it is necessary to activate the AIRS tests in the test scripts by uncommenting the line in the script.

The rt coefficient files (for all instruments supported as listed in Table 3) and input files for running *tstrad.out* the test program are all in the subdirectories *rtcoef\_rttov7*, *rtcoef\_rttov8* and *data* respectively. Output files from the runs on the

**NWP SAF** 

NWPSAF development computer are given in *reftest*. The files in *reftest* can be compared with the output produced locally (the scripts write the output to a subdirectory *test* as \*.*lst* files) and difference files from those in *reftest* are also created *as* \*.*diff* files in the *test* subdirectory. To check the installation has been successful you should check the \*.*diff* files are all of size zero. Note however the TL/AD/K test outputs from running *test\_full.ksh* will differ slightly due to machine precision differences and use of a random number generator in the test code and so typical differences between machines are shown in the listing in Table 6 and sample difference files provided in *reftest*. These differences are normal. Once the code does reproduce the results in the sample files the code can then be linked into the users own particular applications. The subroutine interfaces and file structures are described in detail below and in the annexes and the RTTOV-8 design document.

<	BRUTE FORCE:	-0.2829711887E+02	0.100000381E+01	6	
<	BRUTE FORCE:	-0.2829710928E+02	0.100000043E+01	7	
<	BRUTE FORCE:	-0.2829711349E+02	0.1000000191E+01	8	
<	BRUTE FORCE:	-0.2829712571E+02	0.100000623E+01	9	
<	BRUTE FORCE:	-0.2829696655E+02	0.9999949986E+00	10	
<	BRUTE FORCE:	-0.2829438017E+02	0.9999035979E+00	11	
<	BRUTE FORCE:	-0.2829665391E+02	0.9999839502E+00	12	
<	BRUTE FORCE:	-0.2862066140E+02	0.1011434148E+01	13	
<	BRUTE FORCE:	-0.3012701200E+02	0.1064667524E+01	14	
<	BRUTE FORCE:	-0.2273736754E+02	0.8035226599E+00	15	
-					
>	BRUTE FORCE:	-0.2829711886E+02	0.100000381E+01	6	
>	BRUTE FORCE:	-0.2829710937E+02	0.100000046E+01	7	
>	BRUTE FORCE:	-0.2829711178E+02	0.100000131E+01	8	
>	BRUTE FORCE:	-0.2829712855E+02	0.100000724E+01	9	
>	BRUTE FORCE:	-0.2829702339E+02	0.9999970074E+00	10	
>	BRUTE FORCE:	-0.2829381174E+02	0.9998835099E+00	11	
>	BRUTE FORCE:	-0.2828812740E+02	0.9996826292E+00	12	
>	BRUTE FORCE:	-0.2859223969E+02	0.1010429745E+01	13	
>	BRUTE FORCE:	-0.3069544618E+02	0.1084755591E+01	14	
>	BRUTE FORCE:	-0.1136868377E+02	0.4017613299E+00	15	
8	72,873c872,873				
<	PROFILE= 1 SUMRAD	= -0.7225097989E+01	SUMPROF= -0.7225	097989E+01	
<	PROFILE= 2 SUMRAD	= -0.5618514327E+01	SUMPROF= -0.5618	514327E+01	
-					
>	PROFILE= 1 SUMRAD	= -0.7074762965E+01	SUMPROF= -0.7074	762965E+01	
>	PROFILE= 2 SUMRAD	= -0.1075604858E+02	SUMPROF= -0.1075	604858E+02	

Table 6. Example of typical differences found between NWPSAF generated output and that from theusers machine. The numbers can differ from run to run.

#### 5. Running RTTOV\_8\_7 for your applications

To run RTTOV\_8\_7 for a user's application the test programs supplied **tstrad.F90**, **example\_fwd.F90** can be used as a rough guide or template. Programs should be compiled with the C-style preprocessor options enabled **parkind1** so you can make use of the #include statements for the subroutines declarations. Note for most compilers this implies you need a *.F90* as the file extension which is what is provided to the users. For users with HP compilers it may be necessary to convert the *.F90* file extensions to *.f90* for all the routines. A script **move\_F90\_to\_f90.ksh** is provided for this purpose. Use the modules **rttov\_types** and **rttov\_const** in your program for the definition of derived types (see annex L). It is also important to allocate the various input and output arrays for **rttov\_direct** to the correct dimensions (see **tstrad** for example). Annex M gives an example program with comments to guide the user and this source code is provided in the tar file.

There are only 4 subroutines that must be called which are **rttov\_setup** which does all the general setup tasks in one go, **rttov\_setupchan** which given a list of valid channel numbers computes the various index array sizes required and **rttov\_setupindex** which sets up the various indices and emissivity arrays (see below) and finally the call to **rttov\_direct** itself which actually computes the radiances. Optionally for more flexibility **rttov\_setup** can be replaced by the individual setup routines, **rttov\_errorhandling** to set up the error message and level of verbosity,

**rttov\_readcoeffs** to read in the coefficients requested, **rttov\_initcoeffs** to initialise coefficient arrays and to distribute on different processors for a MPP platform and **rttov\_errorReport** to feedback information on any errors.

Users requiring the TL/AD/K routines may also call these (e.g.  $rttov_k$ ) as required. It is recommended that users look at the header section of the coefficient file for the sensor they wish to simulate as there is useful information such as the definition of channel numbers for that instrument etc. The following steps are recommended in coding a program which calls RTTOV\_8\_7.

#### 5.1. Access to coefficients, initialisation

- Allocate the coefficient structure for the desired number of instruments you want to run inside your program.
- Initialise the logical unit for error/warning messages and the verbosity level. This is performed by **rttov\_errorhandling**, an optional routine which can be called at any time.
- Read the coefficient file by calling **rttov\_readcoeffs** with the instrument triplet (platform id, satellite id, sensor id) and the optional arguments if required (see annex B). One call for each coefficient file.
- Initialise the coefficient file by calling **rttov\_initcoeffs**
- The command **rttov\_setup** is a more general tool which includes a call to **rttov\_errorhandling** and calls to **rttov\_readcoeff** and **rttov\_initcoeffs** for several coefficient files and so may be simpler to use.

See the **test\_coef** and **test\_2\_coef** main programs for an example of the different ways to read coefficients (ascii, binary, already opened or with a list of channels useful for AIRS/IASI to save reading in coefficients for all the channels). If fast performance is required for reading the coefficient files, it is better to access binary coefficient files. The user can use the **rttov\_ascii2bin\_coef** tool to convert the ASCII files provided to binary files on their local machine. The script converts all coefficient files which are present in one directory (edit the script to change directory). Take care of the compilation options because the user should always ensure that the compilation of the binary file creation program is consistent with the compilation for RTTOV. The **rttov\_readcoeff** reads headers for checking the single/double precision and normally will give an error message if an incompatible binary coefficient file is being read, but this may not be fully failsafe. There are several options the user should be aware of in choosing a coefficient file for RTTOV\_8\_7. These are defined in Table 7 below.

Surface emissivity	RTTOV-7	RTTOV-8	RTTOV-8
model options	Old optical depth predictors	Old optical depth predictors	New optical depth
		used in RTTOV-7	predictors <sup>+</sup>
FASTEM-1/2	Yes (0/-1 in input)	Yes (0/-1 in input)	Yes (0/-1 in input)
FASTEM-3	No	Yes defined in new coeff	Yes defined in new
		file	coeff file
ISEM-6	Yes (0 in input)	Yes (0 in input)	Yes (0 in input)
RTTOVSCATT	RTTOV-7	RTTOV-8 old optical depth	RTTOV-8 new optical
		predictors	depth predictors
RTTOVSCATT <sup>+</sup>	No	Yes	Yes

Table 7 Coefficient file a	ptions for RTTOV-7 and 8.
----------------------------	---------------------------

<sup>+</sup>coefficient files are available from web site.

#### **5.2.** Setting up input arrays before each call to RTTOV

Call rttov\_direct(errorstatus, nfrequencies, nchannels, nbtout, nprofiles, channels, polarisations, lprofiles, profiles, coef, addcloud, calcemiss, emissivity, transmission, radiancedata)

Setting up the input arrays is one aspect that is more complicated for RTTOV\_8\_7 than RTTOV-7 due to the inclusion of the polarimetry option and time saving option for "SSM/I like" instruments for RTTOV\_8\_7 and requires some careful explanation. Table 8 gives examples of these arrays for three different sensors and for 2 profiles per RTTOV call. **nfrequencies** is the number of separate frequencies at which a sensor measures radiance e.g. for 1 profile for HIRS this is 19 (the visible channel is excluded), for SSM/I 4 (but note it will be 7 for old RTTOV-7 coeff files) for AMSU-A it is 15 and for AVHRR 3. Inside RTTOV\_8\_7 separate radiance calculations can be performed for each polarisation at a single frequency resulting in **nchannels** radiance streams in the code:

$$nchannels = \sum_{i=1}^{i=nfrequencies} npol(i)$$

Note **npol** (number of polarisations per channel) is 1 for all infrared channels but can vary with channel for microwave sensors (e.g. SSM/I, WINDSAT) from 1 to 4. These radiance streams can then be combined on output (e.g. for AMSU)

**NWP SAF** 

to provide a single brightness temperature/radiance or not combined to give separate brightness temp/radiance for each polarisation and frequency (e.g. for SSM/I). The **nbtout** parameter defines the number of computed brightness temperatures/radiances output from RTTOV\_8\_7. The arrays channels, polarisations and lprofiles contain the corresponding channel, polarisation and profile indices for each computed radiance. Figures 1, 2 and 3 illustrate this structure for AVHRR, SSM/I and AMSU-B. All infrared sensors will be like HIRS or AVHRR.

If the logical array **calcemiss** is set to *.false*, for a channel the emissivity array **emissivity(nchannels)** must contain the surface emissivity to be used for that channel on input and if set to .true. the ISEM model is used as defined in Table 4. For microwave channels again if **calcemiss** is set to *.false*, the emissivity array **emissivity(nchannels)** must contain the surface emissivity to be used for that 'channel' on input (note this is different for each polarisation), and if set to .true. the FASTEM model is used. The FASTEM model used in the model now depends on the coefficient file provided. Microwave coefficient files for both FASTEM-1/2 and FASTEM-3 are available for most sensors. Note if a FASTEM-1/2 coefficient file is used input values of 0 and -1 in the emissivity array can still be used to select FASTEM-1 or 2 as for RTTOV-7.

20		
38	8	10
38	14	20
38	14	10
2	2	2
1,2,3,19,1,2,3,19	1,2,3,4,1,2,3,4	1,2,3,4,5,1,2,3,4,5
1,2,3,19,20,21,38	1,3,4,6,8,10,11,13	1,3,5,7,9,11,13,15,17,19
1,2,3,19,20,21,38	1,1,2,3,3,4,4,5,58,8	1,1,2,2,3,3,4,4,5,5,6,6
1,1,11,1,1,1,,1	2,1,2,2,2,1,2,2	2,2,2,2,2,2,2,2,2,2
1,1,1,,1,2,2,2,2	1,1,1,1,2,2,2,2	1,1,1,1,1,2,2,2,2,2
2 1 1 1 1	38 2 1,2,3,19,1,2,3,19 1,2,3,19,20,21,38 1,2,3,19,20,21,38 1,1,11,1,1,1,,1 1,1,1,,1,2,2,2,2	38       14         2       2         1,2,3,19,1,2,3,19       1,2,3,4,1,2,3,4         1,2,3,19,20,21,38       1,3,4,6,8,10,11,13         1,2,3,19,20,21,38       1,1,2,3,3,4,4,5,58,8         1,1,11,1,1,1,,1       2,1,2,2,2,1,2,2

Table 8. Examples of RTTOV\_8\_7 input parameters

Note the SSM/I numbers assume an RTTOV-8 not an RTTOV-7 coeff file.

The coef array contains the RT coefficients read from the coefficient file. The addcloud parameter is a logical switch which is normally set to false unless the user desires some of the additional downwelling cloudy radiance streams to be computed which increases computation time. This option is needed for RTTOV\_CLD.

#### 5.3. Output arrays from RTTOV\_8\_7

Call rttov\_direct(errorstatus, nfrequencies, nchannels, nbtout, nprofiles, channels, polarisations, lprofiles, profiles, coef, addcloud, calcemiss, emissivity,transmission,radiancedata)

The errorstatus array contains an error code for each profile which if greater than 0 indicates a problem with that profile together with an error message output. Depending on the verbosity level set in rttov\_setup (annex D) messages will be printed on the output logical unit to explain the error. Examples are:

- 0 =Computation OK
- 1 = FATAL error which mean that the profile should be aborted (e.g. unphysical profile input) •
- 2 = WARNING an error which can allow the computation to continue but the results may be suspect (e.g. profile outside basis profile limits)

Annex L defines fully the output radiance, emissivity and transmittance type structures. Table 9 defines in more detail which arrays are used for output by users and their dimensions for rttoy\_direct and gradient routines.

	Table 9     RTTOV_8_7     output arrays				
	Radiance_Type Radiances in <i>mw/cm-1/ster/sq.m</i>				
Туре	Array name	Contents			
real	clear_out(nbtout)	Clear sky top of atmosphere radiance output for each channel			
real	total_out(nbtout)	Clear+cloudy top of atmosphere radiance for given cloud top pressure and fraction for each channel			
real	upclear(nchannels)	clear sky radiance without reflection term			

	1			
real	dnclear(nchannels)	clear sky downwelling radiance		
real	reflclear(nchannels)	clear sky reflected downwelling radiance		
real	overcast(nlev,nchannels)	overcast radiance at given cloud top and above (levels,channels)		
real	downcld(nlev,nchannels)	contribution to radiance of downward cloud emission at given cloud top (levels,channels)		
	Radiance_Type Brig	htness Temperatures degK		
real	out(nbtout)	BT equivalent to total (clear+cloudy) top of atmosphere radiance output for each channel		
real	out_clear(nbtout)	BT equivalent to clear top of atmosphere radiance output for each channel		
	Transmission_Ty	pe Transmittances 0-1		
real	tau_surf(nfrequencies)	transmittance from surface for each channel		
real	tau_layer(nlevels,nfrequencies)	Transmittance from each standard pressure level to to of atmosphere for each channel		
real	od_singlelayer(nlevels,nfrequencies)	single-layer optical depth for each level and channel		
Emissivity 0-1				
real	emissivity(nchannels)	Input surface emissivity values for <i>calcemis=.false</i> . Output emissivity vales for <i>calcemis=.true</i> . Note for microwave channels these are emissivity values for <u>each</u> polarisation not a combined value as in RTTOV-7		

#### 5.4. Running RTTOV\_8\_7

You need to ensure the following in your program which calls RTTOV\_8\_7.

- Allocate the input/output structures to RTTOV with the number of channels, internally computed radiances, output radiances and profiles you want to run with and by the number of fixed pressure levels of the coefficients. See above and Annex G for a detailed description of the variables required for input to RTTOV\_8\_7 and Annex M for example code.
- Initialise the variables, these are defined in the **rttov\_types** module and listed in Annex L. Be careful that units for gases water vapour and ozone are now volume mixing ratio (ppmv) and not specific concentration (kg/kg) as for RTTOV-7. You may give a surface emissivity value for each radiance calculation, but you may also let the code compute it by the use of the models ISEM (IR over ocean) and FASTEM (MW). In this case, you have to initialise the logical calculation of surface emissivity flag (*calcemiss*) to true for each channel. You can also specify whether cloudy calculations are to be performed by use of the logical flag *addcloud* which should be set to false unless cloudy radiances are required.
- Ensure the variables *profiles(i)%zenangle* and *profiles(i)%azangle* contain the satellite zenith angle at the surface and satellite azimuth angle at the surface (from north east is +90 and west is +270) for each profile. Note the latter can be set to zero unless FASTEM-3 is required.
- Ensure the variables *profiles(1) % ozone\_data, profiles(1) % clw\_data* and *profiles(1) % co2\_data* are both set either 'true' or 'false' depending on whether you want to provide a concentration profile for each constituent or not respectively.
- *Make sure the coefficient file for the instrument you want to* simulate is in the same directory as the executable (or better a symbolic link to the filename is made in the directory).
- Call RTTOV (**rttov\_direct**) with the input/output variables and with the coefficient structure corresponding to the instrument you want to simulate.
- When all RTTOV calls are made, then you may free memory by de-allocating the coefficient structure with the **rttov\_dealloc\_coef** routine.
- All user's level RTTOV routines return an error status. This variable should be tested after each call and compared with the different error levels described in the module **rttov\_const** or with 0 which is the "no error" value.
- The **rttov\_cld** and **rttov\_scatt** routines are a level up from **rttov\_direct** but they have almost the same calling structure and arrays to fill. Again the test programs supplied **rttovcld\_test** and **rttovscatt\_test** can be used as examples and similar rules apply to calling **rttov\_direct**. Note however the cloud/hydrometeor profile arrays are input on user defined model levels not on the coefficient file levels and an interpolation is provided to the internal

RTTOV\_8\_7 levels. Remember to compile using the *make cloud* or *make scat* options. To invoke the various cloud physics options in Table 5 the values for kice and kradip must be set in  $cld\_profiles(j)$  % kice and  $cld\_profiles(j)$  % kradip ) as defined in Annex L.

## 6. Known bugs for RTTOV\_8\_7

There are several known bugs in the version *rttov\_8\_7* of the code which are listed below. Corrections to these will be provided via the RTTOV-8 web page <u>http://www.metoffice.gov.uk/research/interproj/nwpsaf/rtm/rtm\_rttov8.html</u> as they become available. They are:

i. The code is only partially optimised for vector machines. More work is underway by a group of developers on NEC, IBM, Cray and Fujitsu platforms to optimise the performance for all machines.

#### 7. Reporting bugs to the NWP SAF

The procedure to report bugs or make comments on the code to the NWP-SAF is as follows:

Send a bug report to <u>nwpsaf@metoffice.gov.uk</u> including the following information:

- RTTOV version number (i.e. 6, 7, 71 or 8\_5 or 8\_7)
- Platform and operating system you are running the code on (e.g. HP, UNIX)
- Compiler used (e.g. HP FORTRAN-90)
- Classification of report as: serious, cosmetic or improvement
- Copy of file rttov\_const.f90 (for RTTOV\_8\_7) or mod\_cparam.f90 (for RTTOV-7)
- Report of problem including any input / output files the SAF can use to reproduce the problem

Once the problem has been analysed it will be posted on the RTTOV web site with a description of the fix if appropriate. There is also a RTTOV email list which you can subscribe to by sending an email to <u>mailto:nwpsaf@metoffice.gov.uk</u> where bugs are announced. If you request the code and sign a licence agreement you will be automatically included on this list.

### 8. Frequently asked questions

This section will be updated on the web pages from time to time.

- 1. Do I need to bother to upgrade my version of RTTOV to RTTOV\_8\_7? *If you want any of the following the answer is yes:* 
  - Cleaner F90 code for integration in your applications
  - Simulations for IASI or WINDSAT
  - Better IR cloudy radiance simulations
  - Improved microwave window channel radiances over the ocean
  - Possibilities to upgrade to newer spectroscopy and hence better accuracy with new coeff files available soon
  - Ability to change number of levels with same executable (i.e. driven by coeff file)
  - Slightly faster execution times, much faster for SSM/I or TMI
  - Much reduced use of memory for AIRS simulations
  - Ability to run scattering calculations for microwave radiances to simulate precipitation effects
- 2. Can I compile the code in single precision? Yes for RTTOV\_8\_7 the precision of the variables are defined by the parkind module. This file needs to be edited to change the precision using the JPRB variable.
- 3. I don't have an ozone or  $CO_2$  or CLW profile to include in the state vector. What can I do? You should set the logical flags ozone\_data or co2\_data or clw\_data to false and the code will assign a reference profile.
- 4. Why do the numbers in the *tstrad\_full.ksh* output (see Table 6) change from run to run? A random number generator is included in the code so different values can be expected. The important thing is SUMPROF=SUMRAD to machine precision.

- 5. My profile top is below the top level required by RTTOV\_8\_7, how do I best extrapolate it for RTTOV? *For water vapour it is best to use the reference profile which is available by the coef structure coef%ref\_prfl\_mr(:,coef%fmv\_gas\_pos(gas\_id\_watervapour))*. *For temperature one can extrapolate from the top level of the model.*
- 6. Can I keep the same interface in my application as for RTTOV-7? *Yes see Annex K but note that not all the new capabilities are available*
- 7. More to be added here.....

Good Luck and please provide me with any feedback on your experiences. Remember do not pass this code on to anyone else without the permission of EUMETSAT. The code is provided to you on an "as is" basis and there is no commitment to maintain it.

### 9. References

Boudala, F.S., Isaac, G.A., Fu, Q. & Cober, S.G., 2002 : Parameterization of effective ice particle size for high-latitude clouds. *Int. J. Climatol.*, **22**, 1267-1284.

Brunel, P. and S. Turner 2003 On the use of Planck-weighted transmittances in RTTOV presented at the 13<sup>th</sup> International TOVS Study Conference, Ste Adele, Canada 29 Oct – 4 Nov 2003. http://cimss.ssec.wisc.edu/itwg/itsc/itsc13/thursday/brunel\_poster.pdf

Chevallier, F., P. Bauer, G. A. Kelly, C. Jakob, and T. McNally, 2001 Model clouds over oceans as seen from space: comparison with HIRS/2 and MSU radiances. J. Climate 14 4216-4229.

DeBlonde, G. and S.J. English 2001 Evaluation of the FASTEM-2 fast microwave oceanic surface emissivity model. Tech. Proc. ITSC-XI Budapest, 20-26 Sept 2000 67-78

English S.J. and T.J. Hewison 1998 A fast generic millimetre wave emissivity model. Microwave Remote Sensing of the Atmosphere and Environment Proc. SPIE 3503 22-30

Eyre J. R. 1991 A fast radiative transfer model for satellite sounding systems. ECMWF Research Dept. Tech. Memo. 176 (available from the librarian at ECMWF).

Garand, L., Turner, D.S., Larocque, M., Bates, J., Boukabara, S., Brunel, P., Chevallier, F., Deblonde, G., Engelen, R., Hollingshead, M., Jackson, D., Jedlovec, G., Joiner, J., Kleespies, T., McKague, D.S., McMillin, L., Moncet, J. L., Pardo, J. R., Rayer, P. J., Salathe, E., Saunders, R., Scott, N. A., Van Delst, P., Woolf, R. 2001 Radiance and Jacobian intercomparison of radiative transfer models applied to HIRS and AMSU channels. J. Geophys. Res., 106, D20, 24,017

Matricardi, M., F. Chevallier and S. Tjemkes 2001 An improved general fast radiative transfer model for the assimilation of radiance observations. ECMWF Research Dept. Tech. Memo. 345 transfer model for the infrared atmospheric sounding interferometer. ECMWF Research Dept. Tech. Memo. 425. <u>http://www.ecmwf.int/publications</u>

Matricardi, M. 2003 RTIASI-4, a new version of the ECMWF fast radiative transfer model for the infrared atmospheric sounding interferometer. ECMWF Research Dept. Tech. Memo. 425. <u>http://www.ecmwf.int/publications</u>

McFarquhar, G.M., Iacobellis, S. & Somerville, R.C.J., 2003 : SCM simulations of tropical ice clouds using observationally based parameterizations of microphysics. *J. Clim.*, **16**, 1643-1664.

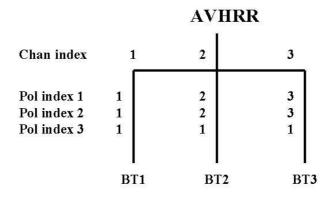
Ou, S. & Liou, K.-N., 1995: Ice microphysics and climatic temperature feedback. Atmos. Res., 35, 127-138.

Saunders R.W., M. Matricardi and P. Brunel 1999 An Improved Fast Radiative Transfer Model for Assimilation of Satellite Radiance Observations. QJRMS, 125, 1407-1425.

Sherlock, V. 1999 ISEM-6: Infrared Surface Emissivity Model for RTTOV-6. NWP SAF report. http://www.metoffice.gov.uk/research/interproj/nwpsaf/rtm/papers/isem6.pdf

Wyser, K., 1998: The effective radius in cice clouds. J. Clim., 11, 1793-1802.

NWP SAF	RTTOV_8_7 Users Guide	Doc ID Version Date	: NWPSAF-MO-UD-008 : 1.9 : 17/11/05



*Figure 1. AVHRR channel definitions nfrequency=3, nchannels=3, nbtout=3* 

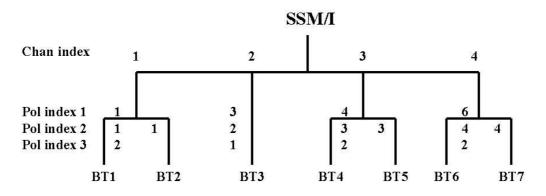
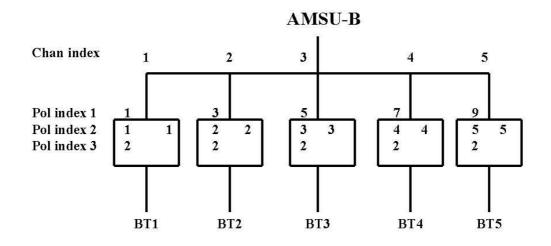


Figure 2 SSM/I channel definitions nfrequency=4, nchannels=7, nbtout=7 (rttov-8 coef file)



*Figure 3 AMSU-B channel definitions nfrequency=5, nchannels=10, nbtout=5* 

### Annex A: RTTOV\_ERRORHANDLING interface

Call rttov\_errorhandling (err\_unit, verbosity\_level)

rttov\_errorhandling may be called at any time. The purpose is to define the level of information messages are sent to which logical unit. The verbosity level allows the user to get various level of error messages or all the information. The logical error unit defines the fortran file unit number on which messages are written. The default value is the one given in the rttov\_const file, on most computers the standard error is 0, but for HP it is 7. The user should set the value according to his system. If no call is made, it is the same as calling the routine with the default values.

#### Subroutine Arguments:

Туре	In/Out	Variable	Description
Integer	Intent (in)	err_unit	Logical error unit
Integer	Intent (in)	verbosity_level	0 = no error messages output
			1 = FATAL errors only printed. these are errors which
			mean that profile should be aborted (e.g. unphysical profile
			input)
			2 = WARNING errors only printed. Errors which can
			allow the computation to continue but the results may be
			suspect (e.g. profile outside basis profile limits)
			3 = INFORMATION messages which inform the user
			about the computation
			Any other value is treated as 3

#### Annex B: RTTOV\_READCOEFFS interface

#### Call rttov\_readcoeffs ( &

& ! out
& ! out
& ! in Optional
) ! in Optional

rttov\_readcoeff is called once per rttov identification (platform, satellite, instrument). The routine is able to create the filename of the coefficient if *instrument(3)* is provided. If *file\_id* is present the coefficient file is opened with this number as logical unit, if not, the first free logical unit (>9) is used. Note that *instrument* or *file\_id* must be present. If *channels* is present, only the corresponding list of channels is extracted from the coefficient file

#### Subroutine Arguments:

Туре	In/Out	Variable	Description
Integer Optional	Intent (in)	instrument(3)	(platform id, satellite id, instrument id)
Integer Optional	Intent (in)	file_id	file logical unit number
Integer Optional	Intent (in)	channels(:)	list of channels to extract
Integer Optional	Intent (in)	kmyproc	Logical processor id
Integer Optional	Intent (in)	kioproc	Processors dedicated to i/o
Integer	Intent (out)	errorstatus	return code
Type( rttov_coef )	Intent (out)	coef	coefficients

**Optional Arguments:** 

Argument	Action if present	Action if not present
Instrument	Filename = rtcoef_ <i>platform_satellite_instrument</i> .bin or	File should be opened by user.
	extension ".dat" for ASCII	File_id must be present
File_id	Open(unit=file_id)	File_id = first free logical unit
Channels	Read only selected channels	Read all channels
kmyproc	Assumes logical processor id is kmyproc	Assumes kmyproc=1
kioproc	Assumes number of i/o processors is kioproc	Assumes kioproc=1

The optional arguments instrument and file\_id determines whether the file is already opened or not If "instrument" is present the routine will try to open the corresponding binary file (extension .bin) in read only mode. If it fails then it tries to open the ASCII file (extension .dat). File is closed before return.

If "instrument" is not present but file\_id is present the routine will access to the coefficient file already opened with the logical unit file\_id.

The ASCII/binary test is performed by reading the first characters, binary files will always start by %RTTOV\_COEFF characters. An ASCII file cannot contain such a string at the beginning of the file because it will be considered as a section name which will not be recognised.

The optional variables kmyproc and kioproc relate to processing on a MPP machine. For users on a single processor platform these variables should not be provided.

# Annex C: RTTOV\_INITCOEFFS interface

#### Call **rttov\_initcoeffs** (

ut
ut
n Optional
n Optional
Optional

rttov\_initcoeffs is called once per rttov identification (platform, satellite, instrument) immediately after rttov\_readcoeffs.

Subroutine Arguments:

Туре	In/Out	Variable	Description
Integer Optional	Intent (in)	knproc	Number of processors
Integer Optional	Intent (in)	kmyproc	Logical processor
Integer Optional	Intent (in)	kioproc	Number of processors dedicated to i/o
Integer	Intent (out)	errorstatus	return code
Type( rttov_coef )	Intent (out)	coef	coefficients

**Optional Arguments:** 

Argument	Action if present	Action if not present
knproc	Assumes number of processors is knproc	Assumes knproc=1
kmyproc	Assumes logical processor id is kmyproc	Assumes kmyproc=1
kioproc	Assumes number of i/o processors is kioproc	Assumes kioproc=1

The optional variables knproc, kmyproc and kioproc relate to processing on a MPP machine. For users on a single processor platform these variables should not be provided.

## Annex D: RTTOV\_SETUP interface

#### Call rttov\_setup (

ttov_setup (	&
& errorstatus,	& ! out
& err_unit,	& ! in
& verbosity_level	,& ! in
& ninst,	& ! in
& coef,	& ! out
& instrument,	& ! in
& channels	) ! in Optional

Rttov\_setup is called only once per main program. It defines the logical unit and verbosity level for information messages (see rttov\_errorhandling) and it reads the coefficients for a set of instruments and an optional list of channels. The routine 'creates' the filename of the coefficient files.

If "channels" is present, only the corresponding list of channels (all >0 values) is extracted from the coefficient file.

Subroutine Arguments:

Туре	In/Out	Variable	Description
Integer	Intent (in)	err_unit	Logical error unit
Integer	Intent (in)	verbosity_level	0 = no error messages output
			1 = FATAL errors only printed.
			2 = WARNING errors only printed.
			3 = INFORMATION messages
			Any other value is treated as 3
Integer	Intent (in)	ninst	Number of RTTOV Ids or instrument
			requested
Integer	Intent (in)	instrument(3,ninst)	platform id; satellite id, instrument id
			for each sensor (see Tables 2/3).
Integer Optional	Intent (in)	channels(:,ninst)	list of channels to extract for each instrument
Integer	Intent (out)	errorstatus (ninst)	return code
Type( rttov_coef )	Intent (out)	coef (ninst)	coefficients

# Annex E: RTTOV\_SETUPCHAN

Call rttov\_setupchan (nprofiles, nchan, coef, nfrequencies, nchannels, nbtout)

rttov\_setupchan is called for every instrument to compute the default values for nfrequencies, nchannels and nbtout.

Subroutine arguments:

Туре	In/Out	Variable	Description	Example for AMSU-A
Integer	Intent (in)	nprofiles	Number of profiles per RTTOV call	3
Integer	Intent (in)	nchan(nprofiles)	Number of channels required for	15,15,15
			each profile	
Integer	Intent (in)	coef	Coefficient file structure	N/A
Integer	Intent (out)	nfrequencies	Number of channels* nprofiles	45
Integer	Intent (out)	nchannels	Number of radiance streams required	90
Integer	Intent (out)	nbtout	Number of output BTs or rads per	45
			call.	

# **Annex F: RTTOV\_SETUPINDEX**

Call subroutine **rttov\_setupindex** (nchan, nprofiles, nfrequencies, nchannels, nbtout, coef, surfem, lprofiles, channels, polarisations, emissivity)

**rttov\_setupindex** is called for every instrument to fill the arrays for *lprofiles, channels, polarisations and emissivity*. This routine assumes ALL channels for which coefficients are read in will be computed. Subroutine arguments:

Туре	In/Out	Variable	Description	Example for SSM/I
Integer	Intent (in)	nchan(nprofiles)	Number of channels/profile required	4,4
Integer	Intent (in)	nprofiles	Number of profiles required	2
Integer	Intent (in)	nfrequencies	Number of channels* nprofiles	8
Integer	Intent (in)	nchannels	Number of radiance streams required	14
Integer	Intent (in)	nbtout	Number of output BTs or rads per call.	14
Real	Intent (in)	coef	Coefficient structure	N/A
Real	Intent (in)	surfem(nprofiles,nchan)	Input surface emissivities	0.5,0.5,0.5,0.5, 0.5,0.5,0.5,0.5
Integer	Intent (out)	lprofiles(nfrequencies)	Profile indices	1,1,1,1,2,2,2,2
Integer	Intent (out)	channels(nfrequencies)	Channel indices	1,2,3,4,1,2,3,4
Integer	Intent (out)	polarisations(nchannels,3)	Polarisation indices	(see Table 7)
Real	Intent (out)	emissivity(nchannels)	Emissivities for input to rttov	0.5,0.5,0.5,0.5

#### Annex G: RTTOV interface

Call **rttov\_direct**(errorstatus, nfrequencies, nchannels, nbtout, nprofiles, channels, polarisations, lprofiles, profiles, & coef, addcloud, calcemiss, emissivity, transmission, radiancedata )

**rttov\_direct** is called for every instrument required for *nprofiles* per call.

Subroutine arguments:

Туре	In/Out	Variable	Description	Example for HIRS
Integer	Intent(out)	errorstatus(nprofiles)	Return flag (0=OK)	0 or >0
Integer	Intent(in)	nfrequencies	Number of channels used * profiles (=nfreq * profiles)	38
Integer	Intent(in)	nchannels	Number of radiance streams computed internally (= nfreq * npol * profiles) npol is required polarisation/channel.	38
Integer	Intent(in)	nbtout	Number of output BTs or radiances returned per call	38
Integer	Intent(in)	nprofiles	Number of profiles	2
Integer	Intent(in)	channels(nfrequencies)	Channel indices	1,2,3,18,19
Integer	Intent(in)	polarisations(nchannels,3)	Polarisation indices	see Table 8
Integer	Intent(in)	lprofiles(nfrequencies)	Profiles indices	1,1,1,1,2,2,2
Type(profile_Type)	Intent(in)	profiles(nprofiles)	Profiles	N/A
Logical	Intent(in)	addcloud	switch for cloud computations	True/False
Type(rttov_coef)	Intent(in)	coef	Coefficients	N/A
Logical	Intent(in)	calcemiss(nchannels)	switch for emissivity calc.	True/False
Real	Intent(inout)	emissivity(nchannels)	surface emissivity	0.98,0.98
Type(radiance_Type)	Intent(inout)	radiancedata	radiances (mw/cm-1/ster/sq.m) & degK	See Table 9
Type(transmission_Ty pe	Intent(out)	transmission	Transmittances (0-1.)	N/A

*nfreq* is the number of separate frequencies per profile at which a sensor measures radiance e.g. for SSM/I this is 4 (but 7 for RTTOV-7 coeff files) for AMSU-A it is 15 and for HIRS 19. *nfrequencies* is the number of separate frequencies for all profiles input per RTTOV call. Inside RTTOV\_8\_7 separate radiance calculations can be performed for each polarisation at a single frequency resulting in *nfrequencies\*npol = nchannels* radiance streams in the code. *npol* can vary with channel. These radiance streams can be combined on output (e.g. for AMSU) to provide a single brightness temperature/radiance or not combined to give separate brightness temp/radiance for each polarisation and frequency (e.g. for SSM/I). The *nbtout* parameter defines the number of computed brightness temperatures/radiances output from RTTOV\_8\_7. The arrays *channels, polarisations* and *lprofiles* contain the corresponding channel, polarisation and profile indices for each computed radiance. Figures 1, 2, 3 illustrate this structure for AVHRR, SSM/I and AMSU-B. All infrared sensors will be like AVHRR.

*emissivity* is calculated for channels when calcemiss for that channel is true. The model depends on the sensor and on the coefficient file, for IR the model is ISEM and for MW FASTEM 1, 2 or 3. The version of the model inside the coefficient file defines the version of the emissivity algorithm (see Table 4).

*addcloud* is a flag that allows the user to compute additional radiances for further cloudy calculations. The flag is copied to the radiance structure (radiance%lcloud) and the array radiance%downcld is calculated and should be allocated by the user.

### **Annex H: RTTOV K interface**

Subroutine **rttov\_k**(errorstatus, nfrequencies, nchannels, nbtout, nprofiles, channels, polarisations, lprofiles, profiles, coef, addcloud, switchrad, calcemiss, emissivity, profiles\_k, emissivity\_k, transmission, transmission\_k, radiancedata, radiance\_k)

rttov\_k is called for every sensor required for nprofiles at a time. The number of calculated radiances is nbtout, the array channels, polarisations and lprofiles contains the corresponding channel, polarisation and profile number for each computed radiance.

Туре	In/Out	Variable	Description
Integer	Intent(out)	errorstatus(nprofiles)	return flag
Integer	Intent(in)	nfrequencies	Number of channels used * profiles
			(=nfreq * profiles)
Integer	Intent(in)	nchannels	Number of radiance streams computed
			internally
			(= nfreq * npol * profiles)
			npol is required polarisation/channel.
Integer	Intent(in)	nbtout	Number of output BTs or radiances
	<b>T</b>		returned per call
Integer	Intent(in)	nprofiles	Number of profiles
Integer	Intent(in)	channels(nfrequencies)	Channel indices (see Table 8)
Integer	Intent(in)	polarisations(nchannels,3)	Polarisation indices (see Table 8)
Integer	Intent(in)	lprofiles(nfrequencies)	Profiles indices (see Table 8)
Type(profile_type)	Intent(in)	profiles(nprofiles)	Profiles
Type(rttov_coef)	Intent(in)	coef	Coefficients
Logical	Intent(in)	addcloud	switch for cloud computations
Logical	Intent(in)	switchrad	Switch for BT/Rad (true for BT)
Logical	Intent(in)	calcemiss(nchannels)	switch for emmissivity calc.
Real	Intent(inout)	emissivity(nchannels)	surface emmissivity
Type(profile_type)	Intent(inout)	profiles_k(nchannels)	K matrix on profile variables
Real	Intent(inout)	emissivity_k(nchannels)	K matrix on surface emissivity
Type(transmission_Type	Intent(inout)	transmission	Transmittances (0-1.)
Type(transmission_Type	Intent(inout)	transmission_k	K of transmittances
Type(radiance_type)	Intent(inout)	radiancedata	Forward model output radiances
			(mw/cm-1/ster/sq.m) & degK
Type(radiance_type)	Intent(inout)	radiance_k	Optional input if a perturbation
	Optional		radiance is already calculated

For normal use there is no need to provide the radiance\_k argument, the routine makes the calculation of the K matrix for a perturbation of 1K (or  $1 \text{ mW/m}^2/\text{ster/cm}^{-1}$  if switchrad is false).

For some applications when the a perturbation is already calculated by the calling program, it is possible to call rttov\_k with the radiance\_k argument. In that case take care total (or BT), overcast and downeld arrays should be initialised and the others set to 0.

State variables considered in the K code

Profile:

All profile structure elements are considered as state variables except:

- profile%skin%surftype constant value
- profile%s2m%o never used in direct model
- profile%ozone\_data constant value; if false then no K for profile%ozone
- profile%co2\_data constant value; if false then no K for profile%co2
- profile%clw\_data constant value; if false or not MW then no K for profile%clw
- profile%zenangle constant value
- profile%azangle constant value

### Annex I: RTTOV TL interface

Subroutine **rttov\_tl**(errorstatus, nfrequencies, nchannels, nbtout, nprofiles, channels, polarisations, lprofiles, profiles, coef, addcloud, calcemiss, emissivity, profiles\_tl, emissivity\_tl, transmission, transmission\_tl, radiancedata, radiancedata\_tl)

**rttov\_tl** is called for every sensor required for nprofiles at a time. The number of calculated radiances is nbtout, the array channels, polarisations and lprofiles contain the corresponding channel, polarisation and profile indices for each computed radiance.

Туре	In/Out	Variable	Description
Integer	Intent(out)	errorstatus(nprofiles)	return flag
Integer	Intent(in)	nfrequencies	Number of channels used * profiles
			(=nfreq * profiles)
Integer	Intent(in)	nchannels	Number of radiance streams computed
			internally
			(= nfreq * npol * profiles)
			npol is required polarisation/channel.
Integer	Intent(in)	nbtout	Number of output BTs or radiances
			returned per call
Integer	Intent(in)	nprofiles	Number of profiles
Integer	Intent(in)	channels(nfrequencies)	Channel indices (see Table 8)
Integer	Intent(in)		Polarisation indices (see Table 8)
		polarisations(nchannels,3)	
Integer	Intent(in)	lprofiles(nfrequencies)	Profiles indices (see Table 8)
Type(profile_type)	Intent(in)	profiles(nprofiles)	Profiles
Type(rttov_coef)	Intent(in)	coef	Coefficients
Logical	Intent(in)	addcloud	switch for cloud computations
Logical	Intent(in)	calcemiss(nchannels)	switch for emissivity calc.
Real	Intent(inout)	emissivity(nchannels)	surface emissivity
Type(radiance_type)	Intent(inout)	radiancedata	Forward model output radiances
			(mw/cm-1/ster/sq.m) & degK
Type(profile_type)	Intent(in)	profiles_tl(nprofiles)	Input profile variable increments
Real	Intent(inout)	emissivity_tl(nchannels)	TL on surface emissivity
Type(transmission_Type	Intent(inout)	transmission	Transmittances (0-1.)
Type(transmission_Type	Intent(inout)	transmission_tl	TL of transmittances
Type(radiance_type)	Intent(inout)	radiancedata	Forward model output radiances
			(mw/cm-1/ster/sq.m) & degK
Type(radiance_type)	Intent(inout)	radiancedata_tl	TL output radiances
			(mw/cm-1/ster/sq.m) & degK

State variables considered in the TL code Profile:

All profile structure elements are considered as state variables except:

- profile%skin%surftype constant value
- profile%s2m%o never used in direct model
- profile%ozone\_data constant value; if false then no TL for profile%ozone
- profile%co2\_data constant value; if false then no TL for profile%co2
- profile%clw\_data constant value; if false or not MW then no TL for profile%clw
- profile%zenangle constant value
- profile%azangle constant value

### Annex J: RTTOV AD interface

Subroutine **rttov\_ad**(errorstatus, nfrequencies, nchannels, nbtout, nprofiles, channels, polarisations, lprofiles, profiles, coef, addcloud, switchrad, calcemiss, emissivity, profiles\_ad, emissivity\_ad, transmission, transmission\_ad, radiancedata, radiancedata\_ad)

**rttov\_ad** is called for every sensor required for nprofiles at a time. The number of calculated radiances is nchannels, the array channels and lprofiles contains the corresponding channel and profile number for each computed radiance.

Туре	In/Out	Variable	Description
Integer	Intent(out)	errorstatus(nprofiles)	return flag
Integer	Intent(in)	nfrequencies	Number of channels used * profiles
			(=nfreq * profiles)
Integer	Intent(in)	nchannels	Number of radiance streams computed
			internally
			(= nfreq * npol * profiles)
			npol is required polarisation/channel.
Integer	Intent(in)	nbtout	Number of output BTs or radiances
			returned per call
Integer	Intent(in)	nprofiles	Number of profiles
Integer	Intent(in)	channels(nfrequencies)	Channel indices (see Table 8)
Integer	Intent(in)		Polarisation indices (see Table 8)
		polarisations(nchannels,3)	
Integer	Intent(in)	lprofiles(nfrequencies)	Profiles indices (see Table 8)
Type(profile_type)	Intent(in)	profiles(nprofiles)	Profiles
Type(rttov_coef)	Intent(in)	coef	Coefficients
Logical	Intent(in)	addcloud	switch for cloud computations
Logical	Intent(in)	switchrad	switch for BT/rad (true for BT)
Logical	Intent(in)	calcemiss(nchannels)	switch for emissivity calc.
Real	Intent(inout)	emissivity(nchannels)	surface emissivity
Type(profile_type)	Intent(inout)	profiles_ad(nchannels)	AD of profile variables
Real	Intent(inout)	emissivity_ad(nchannels)	AD on surface emissivity
Type(transmission_Type	Intent(inout)	transmission	Transmittances (0-1.)
Type(transmission_Type	Intent(inout)	transmission_ad	AD of transmittances
Type(radiance_type)	Intent(inout)	radiancedata	Forward model output radiances
			(mw/cm-1/ster/sq.m) & degK
Type(radiance_type)	Intent(inout)	radiancedata_ad	input perturbation radiance (or BT)

switchrad determines the input perturbation array (and so unit) of radiancedata\_ad. If switchrad is false the radiance array radiancedata\_ad%total is the considered the input, if switchrad is true then the brightness temperature radiancedata\_ad%bt is the input perturbation.For cloudy calculations (flag addcloud set) take care of allocating and initialising (0) the overcast and downcld arrays.

State variables considered in the AD code

Profile:

All profile structure elements are considered as state variables except:

- profile%skin%surftype constant value
- profile%s2m%o never used in direct model
- profile%ozone\_data constant value; if false then no AD for profile%ozone
- profile%co2\_data constant value; if false then no AD for profile%co2
- profile%clw\_data constant value; if false or not MW then no AD for profile%clw
- profile%zenangle constant value

# Annex K: RTTOV-7 interface to RTTOV\_8\_7 code

For RTTOV-7 users who do not want to change their programs which call RTTOV but still want to benefit from the improvements, they may use the RTTOV-7 calls for the **direct model only** compiled using the new RTTOV\_8\_7 library. The RTTOV\_8\_7 library contains the emulation of the modules **mod\_cparam** and the RTTOV-7 subroutines **rttvi**, **rttov**. The interfaces are strictly unchanged from the RTTOV-7 code.

This emulation is only valid for coefficient files on the 43 RTTOV-7 fixed pressure levels with FASTEM-1/2. It also only assumes defaults for the polarisation arrays and coefficient files to be consistent with RTTOV-7 (i.e. SSM/I has 7 channels not 4). The user still has to modify the **mod\_cparam** module for the maximum number of channels, profiles, satellites he wants to process as for the RTTOV-7 code. Note the unit for concentration of gases is mass mixing ratio (kg/kg) for RTTOV-7.

Please refer to the RTTOV-7 documentation for interface details.

## **Annex L: Definition of derived types (structures)**

Only derived types which can be used at the user's level are presented, see rttov\_types.F90 for the full description of all derived types used.

The profile structure is composed of the atmospheric part and two other structures for 2 meters air and skin surface. If the user is not able to provide an ozone profile a  $CO_2$  profile or a cloud liquid water, the flags ozone\_data, co2\_data and clw\_data (unset flag) just need to be set to false. The structures are defined in the following pages.

Туре	Variable	Description
Surface skin		
Type skin_type		
Integer	surftype	0=land, 1=sea, 2=sea-ice
Real	T	radiative skin temperature (K)
Real	fastem(fastem_sp)	land/sea-ice surface parameters
	· · · · · · · · · · · · · · · · · · ·	for fastem-2/3
Surface 2m		
Type s2m_type		
Real	t	temperature (K)
Real	q	water vapour (ppmv)
Real	0	ozone (ppmv) never used
Real	р	surface pressure (hPa)
Real	u	U wind component (m/s)
Real	v	V wind component (m/s)
Atmospheric Profile		
Type profile_type		
Integer	nlevels	number of atmospheric levels
logical	ozone_data	ozone profiles available
logical	co2_data	carbon dioxide profiles available
logical	clw_data	cloud liquid water profiles available
atmosphere defined on nlevels		
Real	p(:)	pressure (hPa)
Real	t(:)	temperature (K)
Real	q(:)	water vapour (ppmv)
Real	o3(:)	ozone (ppmv)
Real	co2(:)	carbon dioxide (ppmv)
Real	clw(:)	cloud liquid water (kg/kg)
surface		
Type(sskin_type)	skin	
Type(s2m_type)	s2m	
angles		
Real	zenangle	local satellite zenith angle (deg)
Real	azangle	local sat azimuth angle (deg) (0- 360; east=90)
Black body cloud		
Real	ctp	cloud top pressure (hPa)
Real	cfraction	cloud fraction (0 - 1) 1 for 100% cloud cover

structure for atmospheric profiles with information on clouds for each level Type profile_cloud_type Integer Real Read Real Read Real Real Real Read Read Real Read Read Read R			
integer     newels       Integer     newels       number of atmospheric levels       atmosphere defined on nlevels       Real     p(:)       Real     p(:)       Real     p(:)       Real     p(:)       Real     p(:)       Real     c(:)       Real     civ(:)       Real     civ(:)       Real     rain(:)       Real     rain(:)       Real     rain(:)       Real     rain(:)       Real     rain(:)       Real     rain(:)       Integer     id_graghts       Integer     id_graghts       Integer     id_sati       satellite ()       Integer     id_comp.lM       <			
Type profile_cloud_type IntegerInevelsnumber of atmospheric levelsatmosphere defined on nievels (nievels+1 for ph)p(:)full-level model pressure (hPa) hall-level model pressure (hPa) hall-level model pressure (hPa) temperature (k)Realp(:)hall-level model pressure (hPa) temperature (k)Realq(:)specific humidity kg/kg (cloud doverRealclv(:)cloud liquid water (kg/kg) (kg/kg) RealRealclv(:)cloud liquid water (kg/kg) (kg/kg)Realclv(:)cloud liquid water (kg/kg) (kg/kg)Realclv(:)solid precipitation (kg/m²)Realsp(:)solid precipitation (kg/m²)Integerkiceloc crystal type (b-bex columns, traggreates)Integerkiceloc crystal type (b-bex columns, traggreates)Integerid_platformplatformIntegerid_sattsatellite ()Integerid_sensorsensorIntegerid_comp_MRTTOV version compatibility levelIntegerid_comp_MRTTOV version compatibility levelIntegerid_comp_MRTTOV version compatibility levelIntegerid_comp_MFMV definition (RTTOV6, RTTOV7, RTTOV8)Integerfmv_gasnumber of channels in file number of channels in file number of class in file integerIntegerfmv_gasnumber of class in file number of class in file integerIntegerfmv_gas_pos(:)resetive position of each gas of gas_d (in umaber of class in file integer<			
Integer         nlevels         number of atmospheric levels           atmosphere defined on nlevels         p(:)         full-level model pressure (hPa)           Real         p(:)         full-level model pressure (hPa)           Real         (c):         specific humidity kg/kg           Real         (c):         cloud cover           Real         (c):         cloud iquid water (kg/kg)           Real         civ(:)         cloud iquid water (kg/kg)           Real         civ(:)         cloud cover           Real         civ(:)         cloud iquid water (kg/kg)           Real         rain(:)         rain (kg/m²)           Real         sp(:)         solid precipitation (kg/m²)           Integer         kice         loc crysiat ype (0-hex columns, h=aggregates)           Integer         kradip         satellite ()           Integer         id_sat         satellite ()           Integer         id_sat         satellite ()           Integer         id_comp_M         RTTOV version compatibility level           Integer         id_creation         creation comment           usat problemation_date         id_creation         satellite           Integer         fmv_model_ver         fast mo			
atmosphere defined on nievels (nievels+1 for ph)       p(:)       full-level model pressure (hPa)         Real       ph(:)       half-level model pressure (hPa)         Real       q(:)       specific humidity kg/kg         Real       q(:)       specific humidity kg/kg         Real       c(:)       cloud loc over         Real       ciw(:)       cloud loc over         Real       ciw(:)       cloud loc over         Real       ciw(:)       cloud loc ver         Real       ciw(:)       cloud loc ver         Real       sp(:)       solid precipitation (kg/m²)         Real       sp(:)       solid precipitation (kg/m²)         Integer       kice       te crystal type (0t-hex columns, traggregates)         Integer       kradip       te crystal type (0t-hex columns, traggregates)         Integer       id_satt       instrument ()         Integer       id_satt       instrument ()         Integer       id_comp_iM       RTTOV version compatibility level         Integer       id_comp_iM       RTTOV version compatibility level         Integer       id_creation       Creation comment         Uccreation       tid_creation       Creation comment         Character (len=32)<		.11.	
(nlevels+1 for ph)     p(:)     full-level model pressure (hPa)       Real     ph(:)     half-level model pressure (hPa)       Real     q(:)     specific humidity kg/kg       Real     q(:)     specific humidity kg/kg       Real     ck(:)     cloud liqui water (kg/kg)       Real     ck(:)     cloud liqui water (kg/kg)       Real     rain(:)     rain (kg/m <sup>2</sup> )       Real     rain(:)     rain (kg/m <sup>2</sup> )       Real     rain(:)     rain (kg/m <sup>2</sup> )       Real     sp(:)     solid precipitation (kg/m <sup>2</sup> )       Integer     kice     le crystal type (0-hex columns, 1-aggregates)       Integer     kice     laggregates)       Integer     id_platform     platform       Integer     id_sensor     satellite ()       Integer     id_comp_lM     RTTOV version compatibility level       Integer     id_creation_date     YYYY MD D       Character (len=32)     id_creation     Creation compatibility level       Integer     fmv_model_def     FW definition (RTTOVs)       Integer     fmv_model_ver     fast model version compatibility       Integer     id_creation     creation comment       Integer     id_creation     gas model version compatibility       Integer     fmv_masa	-	nieveis	number of atmospheric levels
Real $p(:)$ full-level model pressure (hPa)Real $ph(:)$ half-level model pressure (hPa)Real $q(:)$ specific humidity kg/kgReal $q(:)$ specific humidity kg/kgReal $cc(:)$ cloud coverReal $ciw(:)$ cloud coverReal $ciw(:)$ cloud iquid water (kg/kg)Real $ciw(:)$ cloud ice water (kg/kg)Real $ciw(:)$ cloud ice water (kg/kg)Real $sp(:)$ solid precipitation (kg/m <sup>2</sup> )Realsp(:)solid precipitation (kg/m <sup>2</sup> )Integerkicele crystal type (lo-bac columns, l-aggregates)Integerkradipce effective size scheme (0=Ou-Liou, lewyser, 2=Boudala, 3=McFarquhar)Structure for one RTTOV coefficient setpattormType rttov_coefinstsatelilte ()Integerid_instsatelilte ()Integerid_comp_IvIreation compatibility levelIntegerid_comp_IvIRTTOV version compatibility levelIntegerid_comp_IvICreation commentIntegerid_comp_IvIusual name of the satelliteCharacter (len=32)fmv_model_defFMV definition (RTTOV6, RTTOV7, RTTOV8]Integerfmv_gasnumber of channels in fileIntegerfmv_gas, id(i)gas id ist (fmv_gas)Integerfmv_gas, id(i)gas id ist (fmv_gas)Integerfmv_gas_pos(:)number of channels in fileIntegerfmv_gas, id ist (fmv_gas)respecire position of each gas of ga			
Real       ph(:)       half-level model pressure (hPa)         Real       q(:)       temperature (K)         Real       q(:)       specific humidhy kyfs         Real       cc(:)       cloud cover         Real       cl(')       cloud juid water (kg/kg)         Real       clou(:)       cloud ice water (kg/kg)         Real       rain(:)       rain (kg/m²)         Real       rain(:)       rain (kg/m²)         Real       sold precipitation (kg/m²)       loce crystal type (b-hex columns, 1-aggregates)         Integer       kice       loce crystal type (b-hex columns, 1-aggregates)         Integer       id_platform       platform         Integer       id_sansor       satellite ()         Integer       id_sansor       sensor         Integer       id_creation_date       YYYY MM DD         Character (len=32)       id_creation       Creation compatibility level         Aracter (len=32)       fmv_model_ver       fast model version compatibility         Integer       fmv_gas       number of channels in file         Integer       fmv_gas       number of gases in file         Integer       fmv_gas_id(:)       gas if int model version compatibility         Level			
Real       t(:)       temperature (K)         Real       c(:)       cloud cover         Real       c(:)       cloud cover         Real       clw(:)       cloud ice water (kg/kg)         Real       clw(:)       cloud ice water (kg/kg)         Real       rain(:)       rain (kg/m²)         Real       rain(:)       rain (kg/m²)         Real       sp(:)       solid precipitation (kg/m²)         Integer       kice       tecrystat type (0=hex columns, 1=aggregates)         Integer       kice       tecrystat type (0=hex columns, 1=aggregates)         Integer       id_satt       satellite ()         Integer       id_inst       instrument ()         Integer       id_inst       instrument ()         Integer       id_comp_IM       RTTOV version compatibility level         Integer       id_comp_IM       RTTOV version compatibility level         Integer       id_creation_date       YYY MM DD         Character (len=32)       id_comp_Im       usual name of the satellite         FAST_MODEL_VARIABLES section       fmv_model_def       FMV definition (RTTOV6, RTTOV6, RTTOV7, RTTOV8)         Integer       fmv_gas_jos(:)       respective position of each gas of gas id. number of gases in file<			• • • •
Real       q(:)       specific humidity kg/kg         Real       clw(:)       cloud over         Real       clw(:)       cloud ice water (kg/kg)         Real       rain(:)       rain (kg/m²)         Real       sp(:)       solid precipitation (kg/m²)         Integer       kice       lec crystal type (ol-bex columns, 1 taggregates)         Integer       kice       lec crystal type (ol-bex columns, 1 taggregates)         Integer       kice       lec crystal type (ol-bex columns, 1 taggregates)         Integer       kice       laggregates)         Integer       kice       laggregates)         Integer       id_sat       satellite ()         Integer       id_sat       satellite ()         Integer       id_creation_date       2 = Micro Wave         3 = High resolution       creation comment       usual name of the satellite         Character (len=32)       id_creation       creation compatibility level         Character (len=32)       fmv_model_ver       fast model version compatibility         Integer       fmv_gas_id(:)       gas id, number of tasses in file         Integer       fmv_gas_id(:)       gas id, number of gases in file         Integer       fmv_gas_id(:)       gas id, n			,
Real       cc(:)       cloud cover         Real       clw(:)       cloud liquid water (kg/kg)         Real       ciw(:)       cloud ice water (kg/kg)         Real       rain(:)       rain (kg/m²)         Real       sp(:)       solid precipitation (kg/m²)         Integer       kice       lec crystal type (ohex columns, taggregates)         Integer       kice       lec crystal type (ohex columns, taggregates)         Integer       id_platform       platform         Integer       id_sat       satellite ()         Integer       id_sat       satellite ()         Integer       id_sat       satellite ()         Integer       id_comp_lM       RTTOV vave         a = High resolution       reation_date       2 = Micro Wave         a = High resolution       id_creation_date       YY MM DD         Character (len=80)       id_creation_date       fast model version compatibility level         Integer       fmv_model_def       FMV definition (RTTOV6, RTTOV6, RTTOV6, RTTOV6, RTTOV8;         Integer       fmv_gas       number of channels in file         Integer       fmv_gas       number of sases in file         Integer       fmv_gas       number of sases of filest (fmv_gas)			
Real       clw(:)       cloud liquid water (kg/kg)         Real       ciw(:)       cloud ice water (kg/kg)         Real       rain(:)       rain (kg/m²)         Real       sp(:)       solid precipitation (kg/m²)         Integer       kice       lee crystal type (b=hex columns, 1-aggregates)         Integer       kice       lee crystal type (b=hex columns, 1-aggregates)         Integer       kradip       lee defective size scheme (0=Out-Liou, 1-wyser, 2=Boudala, 3=McFarquhar)         Structure for one RTTOV coefficient set       platform       platform         Integer       id_sat       satellite ()       instrument ()         Integer       id_sat       satellite ()       instrument ()         Integer       id_comp_IM       RTTOV version compatibility level 2 = Micro Wave 3 = High resolution         Integer       id_creation_date       YYY MM DD       Character (len=32)         Character (len=32)       fmv_model_def       FMV definition (RTTOV6, RTTOV7, RTTOV8)         Integer       fmv_model_ver       fast model version compatibility level vevel         Integer       fmv_gas_id(:)       gas id.number of tases in file         Integer       fmv_magas       number of tases in file         Integer       fmv_gas.jd(:)       gas id. num			
Real       ciw(i)       cloud ice water (kg/kg)         Real       rain((:)       rain (kg/m²)         Real       sp(:)       solid precipitation (kg/m²)         Integer       kice       lee crystal type (0-hex columns, 1-aggregates)         Integer       kradip       ce effective size scheme (0=Ou-Liou, 1-Wyser, 2=Boudala, 3=McFarquhar)         Structure for one RTTOV coefficient set       platform       platform         Type rttov_coef       id_sat       instrument ()         Integer       id_sat       instrument ()         Integer       id_sat       sensor         Integer       id_creation_date       2         Integer       id_creation_date       YYYY MM DD         Character (len=80)       id_creation       Creation comment         Character (len=32)       fmv_model_ver       fast model version compatibility level         FMST_MODEL_VARIABLES section       fmv_model_ver       fast model version compatibility         Integer       fmv_chn       number of chanels in file         Integer       fmv_chn       number of chanels in file         Integer       fmv_gas       gas id_number igas_id list         Integer       fmv_gas       gas id_number igas_id list         Integer       fmv_gas_n			
Real       rain(:)       rain(kg/m²)         Real       sp(:)       solid precipitation (kg/m²)         Integer       kice       larggregates)         Integer       kradip       ce effective size scheme (0=Ou-Liou, 1=aggregates)         Structure for one RTTOV coefficient set       rain(i)       larggregates)         Type rttov_coef       id_platform       platform         Integer       id_sat       satellite ()         Integer       id_sat       satellite ()         Integer       id_inst       instrument ()         Integer       id_comp_IM       instrument ()         Integer       id_creation_date       2 = Micro Wave         Integer, Dimension(3)       id_creation_date       YYYY MD D         Character (len=32)       fmv_model_def       FMT definition (RTTOV6,         FAST_MODEL_VARIABLES section       fmv_model_ver       fast model version compatibility level         Integer       fmv_gas_id(:)       gas id. number of gases in file         Integer       fmv_gas_id(:)       gas id. number of gases in file         Integer       fmv_gas_jol(:)       respective position of each gas of         Jastellite       fmv_gas_jol(:)       respective position of each gas of         Jastellite			
Realsp(:)solid precipitation (kg/m²)IntegerkiceIce crystal type (0=hex columns, taggregates)Integerkradipice effective size scheme (0=Ou-Liou, 1=Wyser, 2=Boudala, 3=McFarquhar)Structure for one RTTOV coefficient setplatformType rtov_coefid_platformIntegerid_satIntegerid_satIntegerid_satIntegerid_satIntegerid_comp_IMIntegerid_comp_IMIntegerid_creation_dateYYY MM DDCharacter (len=32)Character (len=32)fmv_model_defCharacter (len=32)fmv_model_verIntegerfmv_model_verIntegerfmv_gas_ind(i)Integerfmv_gas_id(i)Integerfmv_gas_id(i)Integerfmv_gas_id(i)Integerfmv_gas_id(i)Integerfmv_gas_id(i)Integerfmv_gas_id(i)Integerfmv_gas_id(i)Integerfmv_gas_id(i)Integerfmv_gas_id(i)Integerfmv_gas_id(i)Integerfmv_gas_id(i)Integerfmv_var(:)Integerfmv_gas)Integerfmv_gas_id(i)Integerfmv_gas_id(i)Integerfmv_gas_id(i)Integerfmv_gas_id(i)Integerfmv_gas_id(i)Integerfmv_gas_id(i)Integerfmv_gas_id(i)Integerfmv_gas_id(i)Integerfmv_gas_id(i)Integerfmv_gas			
IntegerkiceIce crystal type (0=hex columns, t=aggregates) ice effective size scheme (0=Ou-Liou, t=Wyser, 2=Boudala, 3=McFarquhar)Structure for one RTTOV coefficient setid_platformid_platformType rttov_coefid_satsatellite ()Integerid_isstinstrument ()Integerid_isstsatellite ()Integerid_isstinstrument ()Integerid_comp_Ivisatellite ()Integerid_comp_IviRTTOV version compatibility levelIntegerid_creationCreation creation creation called effective sizes commentIntegerid_creationCreation creation creation creation creation creation character (len=32)Character (len=32)fmv_model_defFMV definition (RTTOV6, RTTOV7, RTTOV8)Integerfmv_model_verfast model version compatibility levelIntegerfmv_chnnumber of channels in file fmv_gas_id(:)Integerfmv_gas_pos(:)respective position of each gas of gas_id list (fmv_gas)Integerfmv_war(:)number of variables/predictors by gaz (fmv_gas)Integerfmv_lN(:)number of variables/predictors for Wixed CaseeIntegerfmv_lN(:)number of variables/predictors for Wixed CaseeIntegernwaternumber of variables/predictors for Wixed Vapour	Real	rain(:)	
Integer       kradip       h=aggregates)       ice effective size scheme (0=Ou-Liou, 1=Wyser, 2=Boudala, 3=McFarquhar)         Structure for one RTTOV coefficient set       t=Vyser, 2=Boudala, 3=McFarquhar)         Type rttov_coef       id_platform       platform         Integer       id_sat       satellite ()         Integer       id_isst       instrument ()         Integer       id_isst       instrument ()         Integer       id_isst       sensor         Integer       id_comp_lvl       rist presolution         Integer       id_comp_lvl       RTTOV version compatibility level         Integer       id_creation_date       YYYY MM DD         Character (len=32)       fmv_model_def       FMV definition (RTTOV6,         Character (len=32)       fmv_model_ver       fast model version compatibility level         Integer       fmv_model_ver       fast model version compatibility level         Integer       fmv_gas       number of channels in file         Integer       fmv_gas       number of channels in file         Integer       fmv_gas       number of variables/predictors by         Gas_id ist (fmv_gas)       number of variables/predictors by       gas_id ist (fmv_gas)         Integer       fmv_gas_pos(:)       number of	Real	sp(:)	solid precipitation (kg/m <sup>2</sup> )
Integerkradiplce éřfecive size scheme (0=Ou-Liou, 1=Wyser, 2=Boudala, 3=McFarquhar)Structure for one RTTOV coefficient setid_platformplatformIntegerid_satsatellite ()Integerid_instinstrument ()Integerid_satsatellite ()Integerid_sensorsensorInteger, Dimension(3)id_creation_dateYYYY MM DDCharacter (len=80)id_creationCreation commentCharacter (len=32)fmv_model_defFMV definition (RTTOV6, RTTOV7, RTTOV8)Integerfmv_model_defFMV definition (RTTOV6, RTTOV7, RTTOV8)Integerfmv_model_verfast model version onpatibility levelIntegerfmv_model_verfast model version onpatibilityIntegerfmv_model_verfast model version onpatibilityIntegerfmv_chnnumber of channels in fileIntegerfmv_chnnumber of gases in fileIntegerfmv_gas_jd(:)gas id. number i gas_jd list (fmv_gas)Integerfmv_gas_pos(:)respective position of each gas of gas_ga_jd list (fmv_gas)Integerfmv_lN(:)number of variables/predictors by gaz (fmv_gas)Integerfmv_lN(:)number of variables/predictors for Wixed CasesIntegernwixednumber of variables/predictors for Wixed CasesIntegernwaternumber of variables/predictors for Wixed Cases	Integer	kice	
Structure for one RTTOV coefficient set       id_platform       platform         Type rttov_coef       id_sat       satellite ()         Integer       id_sat       satellite ()         Integer       id_inst       instrument ()         Integer       id_sensor       sensor         Integer       id_comp_lvl       sensor         Integer       id_creation_date       YYYY MM DD         Character (len=80)       id_creation_name       usual name of the satellite         FAST_MODEL_VAR/ABLES section       fmv_model_ver       fast model version compatibility level         Integer       fmv_gas       number of channels in file         Integer       fmv_gas       number of spases in file         Integer       fmv_gas       number of variables/predictors by         Integer       fmv_var(:)       number of variables/predictors by         Integer       fmv_gas.jd(it)       gaz (fmv_gas)         Integer       fmv_gas.jd(it)       number of variables/predictors for         <	Integer	kradip	
Type rttov_coefid_platformplatformIntegerid_platformplatformIntegerid_satsatellite ()Integerid_instinstrument ()Integerid_sensorsensor1 = Infrared2 = Micro Wave2 = Micro Wave3 = High resolutionIntegerid_comp_IvlRTTOV version compatibility levelIntegerid_creation_dateYYYY MM DDCharacter (len=80)id_creationCreation commentcharacter (len=32)id_Common_nameusual name of the satelliteFAST_MODEL_VARIABLES sectionfmv_model_defFMV definition (RTTOV6, RTTOV7, RTTOV8)Integerfmv_model_verfast model version compatibility levelIntegerfmv_model_vergas in dileIntegerfmv_chnnumber of channels in fileIntegerfmv_gasnumber of gases in fileIntegerfmv_qas_jaid(:)gas id. number i gas_jaid list (fmv_gas)Integerfmv_var(:)number of variables/predictors by gaz_id list (fmv_gas)Integerfmv_var(:)number of variables/predictors by gaz_id list (fmv_gas)Integerfmv_VII(:)number of variables/predictors for Wixed GasesIntegernmixednumber of variables/predictors for Wixet Vapour			1=Wyser, 2=Boudala, 3=McFarquhar)
Type rttov_coefid_platformplatformIntegerid_platformplatformIntegerid_satsatellite ()Integerid_instinstrument ()Integerid_sensorsensor1 = Infrared2 = Micro Wave2 = Micro Wave3 = High resolutionIntegerid_comp_IvlRTTOV version compatibility levelIntegerid_creation_dateYYYY MM DDCharacter (len=80)id_creationCreation commentcharacter (len=32)id_Common_nameusual name of the satelliteFAST_MODEL_VARIABLES sectionfmv_model_defFMV definition (RTTOV6, RTTOV7, RTTOV8)Integerfmv_model_verfast model version compatibility levelIntegerfmv_model_vergas in dileIntegerfmv_chnnumber of channels in fileIntegerfmv_gasnumber of gases in fileIntegerfmv_qas_jaid(:)gas id. number i gas_jaid list (fmv_gas)Integerfmv_var(:)number of variables/predictors by gaz_id list (fmv_gas)Integerfmv_var(:)number of variables/predictors by gaz_id list (fmv_gas)Integerfmv_VII(:)number of variables/predictors for Wixed GasesIntegernmixednumber of variables/predictors for Wixet Vapour			
Integerid_platformplatformIntegerid_satsatellite ()Integerid_instinstrument ()Integerid_sensorsensor1 = Infrared2 = Micro Wave3 = High resolutionRTTOV version compatibility levelIntegerid_creation_dateYYYY MM DDCharacter (len=80)id_creationCreation commentCharacter (len=32)id_common_nameusual name of the satelliteFAST_MODEL_VARIABLES sectionfmv_model_defFMV definition (RTTOV6, RTTOV7, RTTOV8)Integerfmv_model_verfast model version compatibility levelIntegerfmv_model_verfast model version compatibility levelIntegerfmv_chnnumber of channels in file mv_gasIntegerfmv_gasnumber of gases in file gas_id list (fmv_gas)Integerfmv_uran(:)number of variables/predictors by gaz (fmv_gas)Integerfmv_V(:)number of variables/predictors by ygaz (fmv_gas)Integerfmv_IVI(:)number of variables/predictors for Wixed GasesIntegernmixednumber of variables/predictors for Wixed Vapour			
Integerid_satsatellite ()Integerid_instinstrument ()Integerid_sensorsensor1 = Infrared2 = Micro Wave3 = High resolutionid_comp_IvlIntegerid_comp_IvlIntegerid_creation_dateVYYY MM DDcharacter (len=80)Character (len=32)id_common_nameCharacter (len=32)fmv_model_defFAST_MODEL_VARIABLES sectionfmv_model_verCharacter (len=32)fmv_model_verIntegerfmv_model_verIntegerfmv_gas_nilleIntegerfmv_chnIntegerfmv_gas_nilleIntegerfmv_gas_nilleIntegerfmv_gas_nilleIntegerfmv_gas_nilleIntegerfmv_gas_nilleIntegerfmv_gas_nilleIntegerfmv_gas_nilleIntegerfmv_gas_nilleIntegerfmv_gas_nilleIntegerfmv_gas_nos(:)Integerfmv_var(:)Integerfmv_uas)Integerfmv_var(:)Integerfmv_uas)Integerfmv_var(:)Integerfmv_gas)Integerfmv_var(:)Integerfmv_gas)Integerfmv_uas)Integerfmv_var(:)Integerfmv_gas)Integerfmv_var(:)Integernumber of variables/predictors bygaz (fmv_gas)number of variables/predictors forMixed Gasesnumber of variables/predictors forMi			
Integerid_instinstrument ()Integerid_sensorsensor1 = Infrared2 = Micro Wave2 = Micro Wave3 = High resolutionIntegerid_comp_lvlRTTOV version compatibility levelInteger, Dimension(3)id_creation_dateYYYY MM DDCharacter (len=80)id_creationCreation commentCharacter (len=32)id_Common_nameusual name of the satelliteFAST_MODEL_VARIABLES sectionfmv_model_defFMV definition (RTTOV6, RTTOV7, RTTOV8)Integerfmv_chnnumber of channels in fileIntegerfmv_gasnumber of gases in fileIntegerfmv_gas_jaid(:)gas id. number i gas_id list (fmv_gas)Integerfmv_wrar(:)number of variables/predictors by gaz (fmv_gas)Integerfmv_lvll(:)number of variables/predictors by gaz (fmv_gas)Integerfmv_lvll(:)number of variables/predictors for Wixed GasesIntegernmixednumber of variables/predictors for Wixed GasesIntegernwaternumber of variables/predictors for Wixed Gases	-		
Integerid_sensorsensorIntegerid_comp_lvla High resolutionIntegerid_comp_lvlRTTOV version compatibility levelInteger, Dimension(3)id_creation_dateYYYY MM DDCharacter (len=80)id_creationCreation commentCharacter (len=32)id_Common_nameusual name of the satelliteFAST_MODEL_VARIABLES sectionfmv_model_defFMV definition (RTTOV6, RTTOV7, RTTOV8)Integerfmv_model_verfast model version compatibility levelIntegerfmv_chnnumber of channels in file fmv_gasIntegerfmv_gasnumber of gases in file gas id. number i gas_id list (fmv_gas)Integerfmv_war(:)number of variables/predictors by gaz (fmv_gas)Integerfmv_lvl(:)number of levels(pres/absorber) by gaz (fmv_gas)Integerfmv_lvl(:)number of variables/predictors for Mixed GasesIntegernmixednumber of variables/predictors for Mixed Gases	-		
Integerid_comp_lvl1 = InfraredInteger ,Dimension(3)id_creation_dateYYYY MM DDCharacter (Ien=80)id_creationCreation compatibility levelCharacter (Ien=32)id_Common_nameusual name of the satelliteFAST_MODEL_VARIABLES sectionfmv_model_defFMV definition (RTTOV6, RTTOV7, RTTOV8)Integerfmv_model_verfast model version compatibility levelIntegerfmv_chnnumber of channels in file fmv_gasIntegerfmv_gasnumber of gases in file fmv_gas)Integerfmv_gas_pos(:)respective position of each gas of gas_id list (fmv_gas)Integerfmv_var(:)number of variables/predictors by gaz (fmv_gas)Integerfmv_lvl(:)number of variables/predictors for Mixed GasesIntegernmixednumber of variables/predictors for Mixed GasesIntegernwaternumber of variables/predictors for Water Vapour	Integer	—	instrument ()
Integerid_comp_IVI2 = Micro Wave 3 = High resolutionInteger ,Dimension(3)id_creation_dateYYYY MM DDCharacter (len=80)id_creationCreation commentCharacter (len=32)id_Common_nameusual name of the satelliteFAST_MODEL_VARIABLES sectionfmv_model_defFMV definition (RTTOV6, RTTOV7, RTTOV8)Integerfmv_model_verfast model version compatibility levelIntegerfmv_chnnumber of channels in fileIntegerfmv_gasnumber of gases in fileIntegerfmv_gas_pos(:)gas id. number i gas_id list (fmv_gas)Integerfmv_var(:)number of variables/predictors by gaz (fmv_gas)Integerfmv_var(:)number of variables/predictors for Mixed GasesIntegernmixednumber of variables/predictors for Wixed GasesIntegernwaternumber of variables/predictors for Water Vapour	Integer	id_sensor	sensor
Integerid_comp_IvI3 = High resolutionInteger ,Dimension(3)id_creation_dateYYYY MM DDCharacter (len=80)id_creationCreation commentCharacter (len=32)id_Common_nameusual name of the satelliteFAST_MODEL_VARIABLES sectionfmv_model_defFMV definition (RTTOV6, RTTOV7, RTTOV8)Integerfmv_model_verfast model version compatibility levelIntegerfmv_chnnumber of channels in file (fmv_gas)Integerfmv_gas_id(:)gas id. number i gas_id list (fmv_gas)Integerfmv_war(:)number of variables/predictors by gaz (fmv_gas)Integerfmv_lvll(:)number of levels(pres/absorber) by gaz (fmv_gas)Integernmixednumber of variables/predictors for Mixed GasesIntegernmixednumber of variables/predictors for Mixed Gases			
Integerid_comp_lvlRTTOV version compatibility levelInteger ,Dimension(3)id_creation_dateYYYY MM DDCharacter (len=80)id_creationCreation commentCharacter (len=32)id_Common_nameusual name of the satelliteFAST_MODEL_VARIABLES sectionfmv_model_defFMV definition (RTTOV6, RTTOV7, RTTOV8)Integerfmv_model_verfast model version compatibility levelIntegerfmv_chnnumber of channels in fileIntegerfmv_gasnumber of gases in fileintegerfmv_gasgas id. number i gas_id list (fmv_gas)Integerfmv_var(:)respective position of each gas of gas_id list (fmv_gas)Integerfmv_var(:)number of variables/predictors by gaz (fmv_gas)Integerfmv_lvl(:)number of variables/predictors for Mixed GasesIntegernmixednumber of variables/predictors for Mixed Gases			2 = Micro Wave
Integer ,Dimension(3) Character (len=80) Character (len=32)id_creation_date id_creation_nameYYYY MM DD Creation comment usual name of the satelliteFAST_MODEL_VARIABLES section Character (len=32)fmv_model_defFMV definition (RTTOV6, RTTOV7, RTTOV8)Integerfmv_model_verfast model version compatibility levelIntegerfmv_chnnumber of channels in fileIntegerfmv_gasnumber of gases in fileIntegerfmv_gas_id(:)gas id. number i gas_id list (fmv_gas)Integerfmv_var(:)number of variables/predictors by gaz (fmv_gas)Integerfmv_lvll(:)number of variables/predictors for Mixed GasesIntegernmixednumber of variables/predictors for Mixed Gases			3 = High resolution
Character (len=80) Character (len=32)id_creation id_Common_nameCreation comment usual name of the satelliteFAST_MODEL_VARIABLES section Character (len=32)fmv_model_defFMV definition (RTTOV6, RTTOV7, RTTOV8)Integerfmv_model_verfast model version compatibility levelIntegerfmv_chnnumber of channels in fileIntegerfmv_gasnumber of gases in fileIntegerfmv_gas_id(:)gas id. number i gas_id list (fmv_gas)Integerfmv_var(:)number of variables/predictors by gaz (fmv_gas)Integerfmv_lvll(:)number of levels(pres/absorber) by gaz (fmv_gas)Integernmixednumber of variables/predictors for Mixed GasesIntegernmixednumber of variables/predictors for Wixed Gases	Integer	id_comp_lvl	RTTOV version compatibility level
Character (len=32)id_Common_nameusual name of the satelliteFAST_MODEL_VARIABLES section Character (len=32)fmv_model_defFMV definition (RTTOV6, RTTOV7, RTTOV8)Integerfmv_model_verfast model version compatibility levelIntegerfmv_chnnumber of channels in fileIntegerfmv_gasnumber of gases in fileintegerfmv_gas_id(:)gas id. number i gas_id list (fmv_gas)Integerfmv_vcas_pos(:)respective position of each gas of gas_id list (fmv_gas)Integerfmv_vrar(:)number of variables/predictors by gaz (fmv_gas)Integerfmv_lvl(:)number of variables/predictors for Mixed GasesIntegernmixednumber of variables/predictors for Mixed Gases	Integer ,Dimension(3)	id_creation_date	YYYY MM DD
FAST_MODEL_VARIABLES sectionfmv_model_defFMV definition (RTTOV6, RTTOV7, RTTOV8)Integerfmv_model_verfast model version compatibility levelIntegerfmv_chnnumber of channels in fileIntegerfmv_gasnumber of gases in fileintegerfmv_gas_id(:)gas id. number i gas_id list (fmv_gas)Integerfmv_vcas_pos(:)respective position of each gas of gas_id list (fmv_gas)Integerfmv_vrar(:)number of variables/predictors by gaz (fmv_gas)Integerfmv_lvl(:)number of levels(pres/absorber) by gaz (fmv_gas)Integernmixednumber of variables/predictors for Mixed GasesIntegernwaternumber of variables/predictors for Water Vapour	Character (len=80)	id_creation	Creation comment
Character (len=32)fmv_model_defFMV definition (RTTOV6, RTTOV7, RTTOV8)Integerfmv_model_verfast model version compatibility levelIntegerfmv_chnnumber of channels in fileIntegerfmv_gasnumber of gases in fileintegerfmv_gas_id(:)gas id. number i gas_id list (fmv_gas)Integerfmv_var_gas_pos(:)respective position of each gas of gas_id list (fmv_gas)Integerfmv_var(:)number of variables/predictors by gaz (fmv_gas)Integerfmv_lvl(:)number of levels(pres/absorber) by gaz (fmv_gas)Integernmixednumber of variables/predictors for Mixed GasesIntegernwaternumber of variables/predictors for Water Vapour	Character (len=32)	id_Common_name	usual name of the satellite
Integerfmv_model_verRTTOV7, RTTOV8)Integerfmv_model_verfast model version compatibility levelIntegerfmv_chnnumber of channels in fileIntegerfmv_gasnumber of gases in fileintegerfmv_gas_id(:)gas id. number i gas_id list (fmv_gas)Integerfmv_gas_pos(:)respective position of each gas of gas_id list (fmv_gas)Integerfmv_var(:)number of variables/predictors by gaz (fmv_gas)Integerfmv_lvl(:)number of variables/predictors by gaz (fmv_gas)Integernmixednumber of variables/predictors for Mixed GasesIntegernwaternumber of variables/predictors for Water Vapour	FAST_MODEL_VARIABLES section		
Integerfmv_model_verRTTOV7, RTTOV8)Integerfmv_model_verfast model version compatibility levelIntegerfmv_chnnumber of channels in fileIntegerfmv_gasnumber of gases in fileintegerfmv_gas_id(:)gas id. number i gas_id list (fmv_gas)Integerfmv_gas_pos(:)respective position of each gas of gas_id list (fmv_gas)Integerfmv_var(:)number of variables/predictors by gaz (fmv_gas)Integerfmv_lvl(:)number of variables/predictors by gaz (fmv_gas)Integernmixednumber of variables/predictors for Mixed GasesIntegernwaternumber of variables/predictors for Water Vapour	Character (len=32)	fmv model def	FMV definition (RTTOV6.
Integerfmv_chnnumber of channels in fileIntegerfmv_gasnumber of gases in fileintegerfmv_gas_id(:)gas id. number i gas_id listIntegerfmv_gas_pos(:)respective position of each gas of gas_id list (fmv_gas)Integerfmv_var(:)number of variables/predictors by gaz (fmv_gas)Integerfmv_lvl(:)number of levels(pres/absorber) by gaz (fmv_gas)Integernmixednumber of variables/predictors for Mixed GasesIntegernmixednumber of variables/predictors for Wixer Vapour			
Integerfmv_chnnumber of channels in fileIntegerfmv_gasnumber of gases in fileintegerfmv_gas_id(:)gas id. number i gas_id listIntegerfmv_gas_pos(:)respective position of each gas of gas_id list (fmv_gas)Integerfmv_var(:)number of variables/predictors by gaz (fmv_gas)Integerfmv_lvl(:)number of levels(pres/absorber) by gaz (fmv_gas)Integernmixednumber of variables/predictors for Mixed GasesIntegernmixednumber of variables/predictors for Wixer Vapour	Integer	fmv_model_ver	
Integerfmv_gasnumber of gases in fileintegerfmv_gas_id(:)gas id. number i gas_id listIntegerfmv_gas_pos(:)respective position of each gas of gas_id list (fmv_gas)Integerfmv_var(:)number of variables/predictors by gaz (fmv_gas)Integerfmv_lvl(:)number of levels(pres/absorber) by gaz (fmv_gas)Integernmixednumber of variables/predictors for Mixed GasesIntegernmixednumber of variables/predictors for Wixer Vapour	Integer	fmv_chn	
integerfmv_gas_id(:)gas id. number i gas_id list (fmv_gas)Integerfmv_gas_pos(:)respective position of each gas of gas_id list (fmv_gas)Integerfmv_var(:)number of variables/predictors by gaz (fmv_gas)Integerfmv_lvl(:)number of levels(pres/absorber) by gaz (fmv_gas)Integernmixednumber of variables/predictors for Mixed GasesIntegernwaternumber of variables/predictors for Water Vapour	-		
Integerfmv_gas_pos(:)(fmv_gas) respective position of each gas of gas_id list (fmv_gas)Integerfmv_var(:)number of variables/predictors by gaz (fmv_gas)Integerfmv_lvl(:)number of levels(pres/absorber) by gaz (fmv_gas)Integernmixednumber of variables/predictors for Mixed GasesIntegernwaternumber of variables/predictors for Wixed Vapour	-	-	
Integerfmv_gas_pos(:)respective position of each gas of gas_id list (fmv_gas)Integerfmv_var(:)number of variables/predictors by gaz (fmv_gas)Integerfmv_lvl(:)number of levels(pres/absorber) by gaz (fmv_gas)Integernmixednumber of variables/predictors for Mixed GasesIntegernwaternumber of variables/predictors for Water Vapour		guou(!)	
Integerfmv_lvl(:)gaz (fmv_gas) number of levels(pres/absorber) by gaz (fmv_gas)Integernmixednumber of variables/predictors for Mixed GasesIntegernwaternumber of variables/predictors for Water Vapour	Integer	fmv_gas_pos(:)	respective position of each gas of
Integer nmixed number of variables/predictors for Nixed Gases number of variables/predictors for Wixed Gases number of variables/predictors for Water Vapour	Integer	fmv_var(:)	
Integer nwater number of variables/predictors for Water Vapour	Integer	fmv_lvl(:)	number of levels(pres/absorber)
Water Vapour	Integer	nmixed	number of variables/predictors for
Integer nozone number of variables/predictors for	Integer	nwater	
	Integer	nozone	number of variables/predictors for

		•
Interior		Ozone
Integer I	nwvcont	number of variables/predictors for WV continuum
Integer	nco2	number of variables/predictors for CO2
Integer	nn2o	number of variables/predictors for N2O
Integer	nco	number of variables/predictors for CO
Integer	nch4	number of variables/predictors for CH4
Integer		number of levels(pres/absorber) same for all gases
GAZ_UNITS section array size is fmv_chn		-
Integer		unit for gaz concentration for each gaz. Specific concentration is 1 (kg/kg), volume mixing ratio is 2 (ppmv) (see rttov_const for
		definition of integer values)
FILTER_FUNCTIONS section array size is fmv_chn		- /
Integer	ff_ori_chn(:)	original chan number
Integer	ff_val_chn(:)	validity of the channel (1=OK)
	ff_cwn (:)	central wave number (cm-1)
	ff_bco (:)	band correction offset (K)
	ff_bcs (:)	band correction slope (K/K)
	ff_gam (:)	gamma factor transm. correction
FUNDAMENTAL_CONSTANTS section		
	fc_speedl	speed of light (cm/s)
Real	fc_planck_c1	first radiation constant
Real	fc_planck_c2	(mW/(m2*sr*cm-4)) second radiation constant (cm*K)
	fc_sat_height	satellite nominal altitude (km)
FASTEM section	io_sat_noignt	
	fastem_ver	fastem version number
-	—	number of coefficients
3	fastem_coef(:)	coefficients (fastem_coef_nb)
	fastem_polar(:)	polarisation of each channel
		0 = 0.5 V+H
		1 = 90 - incident angle
		2 = incident angle
		3 = vertical
		4 = horizontal
		5 = vertical and horizontal
		6 = full stokes vector
SSIREM section array size is fmv_chn		
Integer	ssirem_ver	version number
Integer	ssirem_chn(:)	original chan number
	ssirem_a0(:)	constant coef
	ssirem_a1(:)	first coef
	ssirem_a2(:)	second coef
	ssirem_xzn1(:)	1st exponent on zenith angle
	ssirem_xzn2(:)	2nd exponent on zenith angle
REFERENCE_PROFILE section defined on Mixed gases pressure levels		

NWP SAF	RTTOV_8_7 Users Guide	Doc ID : NWPSAF-MO-UD-008 Version : 1.9 Date : 17/11/05
Real Real	ref_prfl_p(:) ref_prfl_t(:,:)	pressure (hPa) (levels) temperature (K) (levels,
Real	ref_prfl_mr(:,:)	gases) mixing ratio (ppmv) (levels,
PROFILE_LIMITS section Real Real	lim_prfl_p(:) lim_prfl_tmax(:)	gases) pressure (hPa) (levels) max temperature (K) (levels)
Real	lim_prfl_tmin(:) lim_prfl_gmax(:,:)	min temperature (K) (levels) max mixing r (ppmv) (levels, gases)
Real	lim_prfl_gmin(:,:)	min mixing r (ppmv) (levels, gases)
FAST_COEFFICIENTS section		
Real	mixedgas(:,:,:)	Mixed gases coefs (levels, channels, variables)
Real	watervapour(:,:,:)	Water vapour coefs (levels, channels, variables)
Real	ozone(:,:,:)	Ozone coefs (levels, channels, variables)
Real	wvcont(:,:,:)	WV Cont coefs (levels, channels, variables)
Real	co2(:,:,:)	CO2 coefs (levels, channels, variables)
Real	n2o(:,:,:)	N2O coefs (levels, channels, variables)
Real	co(:,:,:)	CO coefs (levels, channels, variables)
Real	ch4(:,:,:)	CH4 coefs (levels, channels, variables)
Auxillary variables		
real	ratoe	ratio (H+R)/R H=sat height, R=Earth radius
real	planck1(:)	C1 * Nu**3
real	planck2(:)	C2 * Nu
real	frequency_ghz(:)	frequency in GHz
Variables for predictors see Scier Validation report	nce and	
real	dp(:)	interval between standard p levels (hPa)
real	dpp(:)	pressure based variable (hPa**2)
real	tstar(:)	layer temp (K)
real	to3star(:)	layer temp for O3 calculations (K)
real	wstar(:)	layer WV (ppmv)
real	ostar(:)	layer O3 (ppmv)
real	co2star(:)	layer CO2 (ppmv)
Radiance and corresponding brig temperature <b>type radiance_type</b>		
Array size is of size nchannels ex cloudy calculations (nlevels, ncha unit for radiance is mw/cm-1/ster/	nnels)	
unit for temperature is Kelvin		
logical	Icloud	if true the last array is calculated if false it does not need to be

		allocated
real	clear(:)	internal clear sky radiance
real	clear_out(:)	clear sky radiance output
real	cloudy(:)	100% cloudy radiance for given cloud
real	total(:)	internal cloudy radiance for given cloud
real	total_out(:)	cloudy radiance for given cloud output
real	out(:)	BT equivalent to total radiance output
real	out_clear(:)	BT equivalent to clear radiance output
real	bt(:)	internal BT equivalent to total radiance
real	bt_clear(:)	internal BT equivalent to clear radiance
real	upclear(:)	clear sky radiance without reflection term
real	dnclear(:)	clear sky downwelling radiance
real	reflclear(:)	reflected clear sky downwelling
Teal	Tenciear(.)	radiance
real	overcast(:,:)	overcast radiance at given cloud top (levels,channels)
real	downcld(:,:)	contribution to radiance of downward cloud emission at given cloud top (levels,channels)
Emissivity and radiance arrays for cloudy conditions <b>type radiance_cloud_type</b> see rttov_cld Array size is of size nchannels except for cloudy calculations (nlevels, nchannels) First part, same definition as the radiance type		
logical	Icloud	if true the last array is calculated
logical	101000	if false is not allocated
real	clear(:)	internal clear sky radiance
real	clear_out(:)	clear sky radiance output
real	cloudy(:)	100% cloudy radiance for given cloud
real	total(:)	internal cloudy radiance for given cloud
real	total_out(:)	cloudy radiance for given cloud output
real	out(:)	BT equivalent to total radiance output
real	out_clear(:)	BT equivalent to clear radiance output
real	bt(:)	Brightness temp equivalent to total radiance
real	bt_clear(:)	Brightness temp equivalent to clear radiance
real	upclear(:)	clear sky radiance without reflection term

real	dnclear(:)	clear sky downwelling radiance
real	reflclear(:)	reflected clear sky downwelling radiance
real	overcast(:,:)	overcast radiance at given cloud top (levels,channels)
real	downcld(:,:)	contribution to radiance of downward cloud emission at given
		cloud top (levels,channels)
Second part Cloud specific real	cldemis(:,:)	cloud emissivity (levels, channels)
real	wtoa(:,:)	toa weights of of cloud layers
real	wsurf(:,:)	surface weights of cloud layers
real	cs_wtoa(:)	contribution from clear sky fraction
	cs_wsurf(:)	contribution from clear sky fraction
Third part scatt specific		
type rttov_scatt_coef see rttov_scatt		
Array sizes for Mie tables are defined by mfreq, mtype, mtemp, mwc in that order		
integer	nhydro	Number of hydrometeors in computation
integer	mtype	Number of hydrometeors in Mie tables
integer	mfreqm	Number of frequencies in Mie tables
integer	mtemp	Number of temperature bins in Mie tables
integer	mwc	Number of water bins in Mie tables
real	offset_temp_rain	temperature offset in table for rain type
real	offset_temp_sp	temperature offset in table for solid prec. type
real real	offset_temp_liq	temperature offset in table for cloud water type temperature offset in table for
real	offset_temp_ice offset_temp_water	cloud ice type liquid/ice water offset in table
real	scale_water	log10(liquid/ice water) scaling factor in table
real	from_scale_water	coefficients for rain unit conversion (mm.h-1 to g.m-3)
real	conv_rain(2)	coefficients for solid prec. unit conversion (mm.h-1 to g.m-3)
real	conv_sp (2)	coefficients for cld water conversion (not used)
real	conv_liq (2)	coefficients for cloud ice conversion (not used)
real	conv_ice (2)	coefficients for cloud ice conversion (not used)
real	mie_freq(:,:,:,:)	list of frequencies in Mie table
real	ext(:,:,:,:)	extinction coefficent table
real real	ssa(:,:,:,:) asp(:,:,:,:)	single scattering albedo table assymetry parameter table
transmissions and optical depths		
type transmission_type	I	
-11		I I

NWP SAF	RTTOV_8_7 Users Guide	Doc ID Version Date	: NWPSAF-MO-UD-008 : 1.9 : 17/11/05
		Date	: 17/11/05

! Transmissions and optical depths (unitle	ess)	
real	tau_surf(:)	transmittance from surface (array size is nchannels)
real	tau_layer(:,:)	transmittance from each standard
		pressure level
real	od_singlelayer(:,:)	single-layer optical depth

### Annex M: Example of user interface program to run RTTOV\_8\_7

Program example\_fwd

1 ! This software was developed within the context of the EUMETSAT Satellite Application Facility on ١ ! Numerical Weather Prediction (NWP SAF), under the ! Cooperation Agreement dated 25 November 1998, between ! EUMETSAT and the Met Office, UK, by one or more partners within the NWP SAF. The partners in the NWP SAF are ١ the Met Office, ECMWF, KNMI and MeteoFrance. 1 Copyright 2004, EUMETSAT, All Rights Reserved. 1 \*\*\*\*\*\*\*\*\* TEST PROGRAM FOR RTTOV SUITE FORWARD MODEL ONLY RTTOV VERSION 8\_7 ! To run this program you must have the following files ! either resident in the same directory or set up as a ! symbolic link: ! prof.dat -- input profile ! rtcoef\_platform\_id\_sensor.dat -- coefficient file to match ! the sensor you request in the input dialogue ! There are unix scripts available to set up the files above and ! run this program (e.g. tstrad\_full.scr) ! The output is generated in a file called print.dat. 1 ! If the user wants to use this example to create his own ! program he will have to modify the code between ! comment lines of that kind: 1=: !=====Read =====start======== 1 code to be modified ! !=====Read ===== end ======== ! Current Code Owner: SAF NWP ! History: ! Version Date Comment 1 -----\_\_\_\_\_ ! 1.0 27/04/2004 orginal (based on tstrad) P. Brunel ! 1.1 09/08/2004 modified to allow for variable no. channels/per profile R. Saunders ١ ! Code Description: Fortran 90. ! Language: ! Software Standards: "European Standards for Writing and Documenting Exchangeable Fortran 90 Code". 1 ١ Use rttov\_const, Only : & errorstatus\_success,& errorstatus\_warning,& errorstatus\_fatal

Use rttov\_types, Only : & rttov\_coef ,& profile\_Type ,& transmission\_Type ,& radiance\_Type Use parkind1, Only : jpim ,jprb Implicit None 1 #include "rttov\_direct.interface" #include "rttov\_readcoeffs.interface" #include "rttov\_initcoeffs.interface" #include "rttov\_v2q.interface" #include "rttov\_setupchan.interface" #include "rttov setupindex.interface" #include "rttov errorhandling.interface" #include "rttov\_dealloc\_coef.interface" #include "rttov errorreport.interface" ! Commons 1 ! Functions \_\_\_\_\_ 1 Integer(Kind=jpim) :: iup=20 ! unit for profile file Integer(Kind=jpim) :: ioout=21 ! unit for output ! One profile per run Integer (Kind=jpim) :: nprof = 1 ! RTTOV\_errorhandling interface Integer :: Err Unit ! Logical error unit (<0 for default) Integer :: verbosity\_level ! (<0 for default) ! RTTOV readcoeffs interface 1== Integer(Kind=jpim) :: errorstatus Integer(Kind=jpim) :: instrument(3) Type( rttov\_coef ) :: coef ! coefficients Integer(Kind=jpim), Allocatable :: lchan(:) ! RTTOV interface !======= Integer(Kind=jpim), Allocatable :: rttov\_errorstatus(:) ! rttov error return code Integer(Kind=jpim) :: nfrequencies Integer(Kind=jpim) :: nchannels Integer(Kind=jpim) :: nbtout Integer(Kind=jpim), Allocatable :: channels (:) Integer(Kind=jpim), Allocatable :: polarisations (:,:) Integer(Kind=jpim), Allocatable :: lprofiles (:) Type(profile\_Type) :: profiles(1)! ONE profile but need array :: addcloud = .True. !Logical Logical :: addcloud = .False. Logical, Allocatable :: calcemiss(:) Real(Kind=jprb), Allocatable :: emissivity (:) Type(transmission\_Type) :: transmission ! transmittances and layer optical depths

**NWP SAF** 

Type(radiance\_Type) :: radiance

Real(Kind=jprb), Allocatable :: input\_emissivity (:) Character (len=80) :: errMessage Character (len=6) :: NameOfRoutine = 'tstrad'

! variables for input

! Parameter for WV conversion used in all tstrad suite Real(Kind=jprb), Parameter :: q\_mixratio\_to\_ppmv = 1.60771704e+6\_JPRB

Integer(Kind=jpim), Parameter :: mxchn = 9000 ! max number of channels Integer(Kind=jpim) :: input\_chan(mxchn) Real(Kind=jprb) :: input\_ems(mxchn) Real(Kind=jprb), Allocatable :: ems(:) Real(Kind=jprb) :: zenith Real(Kind=jprb) :: azimut Integer(Kind=jpim) :: ivch, ich Real(Kind=jprb) :: ems\_val Integer(Kind=jpim), Allocatable :: nchan(:) Integer(Kind=jpim) :: isurf

```
! printing arrays
Real(Kind=jprb), Allocatable :: pr_radcld(:)
Real(Kind=jprb), Allocatable :: pr_trans(:)
Real(Kind=jprb), Allocatable :: pr_emis(:)
Real(Kind=jprb), Allocatable :: pr_upclr(:)
Real(Kind=jprb), Allocatable :: pr_upclr(:)
Real(Kind=jprb), Allocatable :: pr_refclr(:)
Real(Kind=jprb), Allocatable :: pr_ovcst(:,:)
```

! loop variables Integer :: j, jpol Integer :: np Integer :: ilev, nprint Integer :: ios

Integer(Kind=jpim) :: alloc\_status(40)

!- End of header -----

errorstatus = 0 $alloc_status(:) = 0$ 

```
Write(0,*) 'enter azimut angle in degrees'
Read(*,*) azimut
!
nchan = 0
Read(*,*,iostat=ios) ich, ivch, ems_val ! channel number, validity, emissivity
Do While (ios == 0)
 If (ivch = 0) Then
   nchan(nprof) = nchan(nprof) + 1
   input_chan(nchan(nprof)) = ich
   input_ems(nchan(nprof)) = ems_val
 Endif
 Read(*,*,iostat=ios) ich, ivch, ems_val
End Do
!Pack channels and emmissivity arrays
Allocate(nchan(nprof))
Allocate(lchan(nchan(nprof))) ! Note these array sizes nchan can vary per profile
Allocate(ems(nchan(nprof))) ! but for this example assume 1 profile/call with same channels
lchan(:) = input chan(1:nchan(nprof))
ems(:) = input_ems(1:nchan(nprof))
١
!===== Interactive inputs == end ==========
                               _____
```

```
!Initialise error management with default value for
! the error unit number and
! Fatal error message output
Err unit = -1
!verbosity\_level = 1
! All error message output
verbosity_level = 3
Call rttov_errorhandling(Err_unit, verbosity_level)
!Read and initialise coefficients
1_____
Call rttov readcoeffs (errorstatus, coef, instrument, channels = lchan(:))
If (errorstatus = 0) Then
  Write(*,*) 'error rttov_readcoeffs :',errorstatus
  Stop "error rttov readcoeffs"
Else
  Write(*,*) 'rttov_readcoeffs OK:'
Endif
Call rttov_initcoeffs (errorstatus,coef)
If (errorstatus = 0) Then
  Write(*,*) 'error rttov_initcoeffs :',errorstatus
  Stop "error rttov_initcoeffs"
Else
  Write(*,*) 'rttov_initcoeffs OK:'
Endif
! security if input number of channels is higher than number
! stored in coeffs
If( nchan(nprof) > coef % fmv_chn ) Then
 nchan(nprof) = coef % fmv_chn
Endif
```

!Open output file Open(IOOUT,file='print.dat',status='unknown',form='formatted',iostat=ios) If (ios = 0) Then

Write(\*,\*) 'error opening the output file ios= ',ios Stop Endif !====== Read profile == start ======= Open(iup, file='prof.dat',status='old',iostat=ios) If (ios = 0) Then Write(\*,\*) 'error opening profile file ios= ',ios Stop Endif ! Do allocation of profile arrays with the number of levels. ! Take care that the number and pressure levels should be ! the same as the ones of the coefficient file. profiles(1) % nlevels = coef % nlevels Allocate(profiles(1) % p(coef % nlevels) ,stat= alloc status(1)) Allocate(profiles(1) % t(coef % nlevels) ,stat= alloc status(2)) Allocate(profiles(1) % q(coef % nlevels) ,stat= alloc\_status(3)) Allocate(profiles(1) % o3(coef % nlevels), stat= alloc\_status(4)) Allocate(profiles(1) % clw(coef % nlevels),stat= alloc\_status(5)) If  $(Any(alloc_status \neq 0))$  Then errorstatus = errorstatus\_fatal Write( errMessage, '( "mem allocation error for profile")' ) Call Rttov\_ErrorReport (errorstatus, errMessage, NameOfRoutine) Stop End If ! Presures are from reference profile profiles(1) % p(:) = coef % ref\_prfl\_p(:) ! read pressure, temp (K), WV (lnq), O3 (ppmv) ! take care of doing the unit conversions to ! hPa, K and ppmv Read(iup,\*) profiles(1) % t(:) Read(iup,\*) profiles(1) % q(:) Read(iup,\*) profiles(1) % o3(:) Read(iup,\*) profiles(1) % clw(:) ! 2 meter air variables Read(iup,\*) profiles(1) % s2m % t ,& & profiles(1) % s2m % q ,& & profiles(1) % s2m % p ,& & profiles(1) % s2m % u ,& & profiles(1) % s2m % v ! Convert lnq to q in ppmv for profile  $profiles(1) \% q(:) = (Exp(profiles(1) \% q(:)) / 1000._JPRB) * q_mixratio_to_ppmv$ profiles(1) % s2m % q =  $(Exp(profiles(1) \% s2m \% q) / 1000._JPRB) * q_mixratio_to_ppmv$ ! Skin variables Read(iup,\*) profiles(1) % skin % t ,& & profiles(1) % skin % fastem ! Cloud variables Read(iup,\*) profiles(1) % ctp,& & profiles(1) % cfraction ! we have an ozone profile

profiles(1) % ozone\_Data =.True.
! we do not have CO2 profile
profiles(1) % co2\_Data =.False.
! check Cloud liquid water profile
profiles(1) % clw\_Data = profiles(1) % clw(1) >= 0.0\_JPRB

! Other variables from interactive inputs profiles(1) % skin % surftype = isurf profiles(1) % zenangle = zenith profiles(1) % azangle = azimut

! Setup default number of frequencies, channels, output BTs ! for the coeff file. These are then used by rttov indexsetup ! to set up channel and polarisation indices. ! Take care that this routine is only valid if ! the user has selected a list of channels (channels = ) ! for the rttov readcoeffs or rttov setup routine Call rttov\_setupchan(nprof,nchan,coef,nfrequencies, & & nchannels, nbtout) Allocate( rttov\_errorstatus(1) ,stat= alloc\_status(1)) Allocate( channels ( nfrequencies ) ,stat= alloc\_status(2)) Allocate(lprofiles (nfrequencies) ,stat= alloc status(3)) Allocate( emissivity ( nchannels ) stat = alloc status(4)Allocate( input\_emissivity ( nchannels ), stat= alloc\_status(5)) Allocate( calcemiss ( nchannels ) ,stat= alloc status(6)) Allocate( polarisations(nchannels,3) ,stat= alloc\_status(7)) ! allocate transmittance structure Allocate( transmission % tau surf (nchannels) ,stat= alloc status(8)) Allocate( transmission % tau\_layer (coef % nlevels, nchannels), stat= alloc\_status(9)) Allocate(transmission % od singlelayer(coef % nlevels, nchannels), stat= alloc status(10)) ! allocate radiance results arrays with number of channels Allocate( radiance % clear (nchannels ), stat= alloc\_status(11)) Allocate(radiance % cloudy (nchannels), stat = alloc status(12)) Allocate( radiance % total ( nchannels ) ,stat= alloc\_status(13)) Allocate( radiance % bt (nchannels), stat= alloc\_status(14)) Allocate( radiance % bt\_clear ( nchannels ) ,stat= alloc\_status(15)) Allocate( radiance % upclear ( nchannels ), stat= alloc\_status(16)) Allocate( radiance % dnclear ( nchannels ) ,stat= alloc\_status(17)) Allocate( radiance % reflclear( nchannels ), stat= alloc\_status(18)) Allocate( radiance % overcast ( coef % nlevels, nchannels ), stat= alloc\_status(19)) ! allocate the cloudy radiances with full size even ! if not used Allocate( radiance % downcld ( coef % nlevels, nchannels ), stat= alloc\_status(20)) Allocate( radiance % out ( nbtout ) ,stat= alloc\_status(21)) Allocate( radiance % out\_clear( nbtout ), stat= alloc\_status(22)) Allocate( radiance % total out( nbtout ), stat= alloc status(23)) Allocate( radiance % clear\_out( nbtout ), stat= alloc\_status(24)) If (Any(alloc status = 0)) Then errorstatus = errorstatus\_fatal

**NWP SAF** 

Write(errMessage, '( "mem allocation error prior to rttov\_direct")' ) Call Rttov\_ErrorReport (errorstatus, errMessage, NameOfRoutine) Stop

End If

! Build the list of channels/profiles indices

! outputs are lprofiles, channels, polarisations, emissivity

! Take care that this routine is only valid if

! the user has selected a list of channels

! for the rttov\_readcoeffs or rttov\_setup routine (channels = )

 $Call\ rttov\_setup index\ (nchan,nprof,nfrequencies,nchannels,nbtout,coef, \&$ 

& ems,lprofiles,channels,polarisations,emissivity)

! save input values of emissivities for all calculations ! calculate emissivity where the input emissivity value is less than 0.01 input\_emissivity(:) = emissivity(:) calcemiss(:) = emissivity(:) < 0.01\_JPRB

! Call RTTOV forward model Call rttov\_direct( & rttov\_errorstatus, & ! out nfrequencies, & ! in nchannels, & ! in nbtout, & ! in nprof, & ! in channels, & ! in polarisations,& ! in lprofiles, & ! in profiles, & ! in & ! in coef, addcloud, & ! in calcemiss, & ! in emissivity, & ! inout transmission,& ! out radiance ) ! inout

If ( Any( rttov\_errorstatus(:) == errorstatus\_warning ) ) Then Write ( ioout, \* ) 'rttov\_direct warning' End If

```
If ( Any( rttov_errorstatus(:) == errorstatus_fatal ) ) Then
Write ( 0, * ) 'rttov_direct error'
Stop
End If
```

! transfer data to printing arrays Allocate(pr\_radcld(nbtout) ,stat= alloc\_status(1)) Allocate(pr\_trans(nbtout) ,stat= alloc\_status(2)) Allocate(pr\_emis(nbtout) ,stat= alloc\_status(3)) Allocate(pr\_trans\_lev(coef % nlevels,nbtout) ,stat= alloc\_status(4)) Allocate(pr\_upclr(nbtout) ,stat= alloc\_status(5)) Allocate(pr\_dncld(coef % nlevels,nbtout) ,stat= alloc\_status(6)) Allocate(pr\_refclr(nbtout) ,stat= alloc\_status(7)) Allocate(pr\_ovcst(coef % nlevels,nbtout) ,stat= alloc\_status(8)) If( Any(alloc\_status /= 0) ) Then errorstatus = errorstatus\_fatal **NWP SAF** 

```
Write( errMessage, '( "mem allocation error for printing arrays")' )
Call Rttov_ErrorReport (errorstatus, errMessage, NameOfRoutine)
Stop
End If
pr_radcld(:) = 0.0_JPRB
```

```
pr trans(:) = 0.0 JPRB
pr_emis(:) = 0.0_JPRB
pr_trans_lev(:,:) = 0.0_JPRB
pr_upclr(:) = 0.0_JPRB
pr_dncld(:,:) = 0.0_JPRB
pr_refclr(:) = 0.0_JPRB
pr_ovcst(:,:) = 0.0_JPRB
Do j = 1, nchannels
 jpol = polarisations(j,2)
 pr radcld(jpol) = radiance % cloudy(j)
 pr trans(jpol) = Transmission % tau surf(J)
 pr emis(jpol) = emissivity(j)
 pr_upclr(jpol) = radiance % upclear(J)
 pr_refclr(jpol) = radiance % reflclear(J)
 Do ilev = 1 , coef % nlevels
   pr_trans_lev(ilev,jpol) = Transmission % tau_layer(ilev,J)
   pr_dncld(ilev,jpol) = radiance % downcld(ILEV,J)
   pr_ovcst(ilev,jpol) = radiance % overcast(ILEV,J)
 Enddo
Enddo
```

```
OUTPUT RESULTS
!
١
NPRINT = 1 + Int((nbtout-1)/10)
Write(IOOUT,*)' ------
Write(IOOUT,*)' Instrument ', instrument(3)
Write(IOOUT,*)' ------'
Write(IOOUT,*)'
Write(IOOUT,777)instrument(2), profiles(1)% zenangle, profiles(1)% azangle, profiles(1)% skin% surftype
Write(IOOUT,222) radiance % out(:)
Write(IOOUT,*)'
Write(IOOUT,*)'CALCULATED RADIANCES: SAT =', instrument(2)
Write(IOOUT,222) radiance % total_out(:)
Write(IOOUT,*)'
Write(IOOUT,*)'CALCULATED OVERCAST RADIANCES: SAT =', instrument(2)
Write(IOOUT,222) pr_radcld(:)
Write (IOOUT,*)'
Write(IOOUT,*)'CALCULATED SURFACE TO SPACE TRANSMITTANCE: S'&
       'AT = ', instrument(2)
  &
Write(IOOUT,4444) pr_trans(:)
Write (IOOUT,*)'
Write(IOOUT,*)'CALCULATED SURFACE EMISSIVITIES '&
       ,'SAT =',instrument(2)
  &
Write(IOOUT,444) pr_emis(:)
1
If(nchan(nprof) \le 20)Then
 Do NP = 1, NPRINT
   Write (IOOUT,*)'
```

Write (IOOUT,\*)'Level to space transmittances for channels' Write(IOOUT,1115) (LCHAN(J),& & J = 1 + (NP-1)\*10, Min(10+(NP-1)\*10, nbtout))Do ILEV = 1, coef % NLEVELS Write(IOOUT,4445)ILEV,(pr\_trans\_lev(ilev,J),& &  $J = 1 + (NP-1) \times 10, Min(10 + (NP-1) \times 10, nbtout))$ End Do Write(IOOUT,1115) (LCHAN(J),& &  $J = 1 + (NP-1) \times 10, Min(10 + (NP-1) \times 10, nbtout))$ End Do Endif 1 ! deallocate model profiles atmospheric arrays Deallocate( profiles(1) % p ,stat=alloc\_status(1)) Deallocate( profiles(1) % t ,stat=alloc\_status(2)) Deallocate( profiles(1) % q ,stat=alloc status(3)) Deallocate( profiles(1) % o3 ,stat=alloc status(4)) Deallocate( profiles(1) % clw, stat=alloc status(5)) If (Anv(alloc status = 0)) Then errorstatus = errorstatus fatal Write( errMessage, '( "mem deallocation error")' ) Call Rttov ErrorReport (errorstatus, errMessage, NameOfRoutine) Stop End If ! number of channels per RTTOV call is only nchannels Deallocate( channels \_,stat=alloc\_status(2)) Deallocate( lprofiles ,stat=alloc status(3)) Deallocate( emissivity ,stat=alloc status(4)) Deallocate( calcemiss ,stat=alloc\_status(5)) ! allocate transmittance structure Deallocate( transmission % tau surf ,stat= alloc\_status(6)) Deallocate( transmission % tau\_layer ,stat= alloc\_status(7)) Deallocate(transmission % od singlelayer,stat= alloc status(8)) ! allocate radiance results arrays with number of channels Deallocate( radiance % clear ,stat=alloc\_status(9)) Deallocate( radiance % cloudy ,stat=alloc\_status(10)) Deallocate( radiance % total ,stat=alloc\_status(11)) ,stat=alloc\_status(12)) Deallocate( radiance % bt Deallocate( radiance % bt\_clear ,stat=alloc\_status(13)) Deallocate( radiance % upclear ,stat=alloc\_status(14)) Deallocate( radiance % dnclear ,stat=alloc\_status(15)) Deallocate( radiance % reflclear, stat=alloc\_status(16)) Deallocate( radiance % overcast ,stat=alloc\_status(17)) Deallocate( radiance % downcld ,stat=alloc\_status(18)) Deallocate( radiance % out ,stat= alloc\_status(19)) Deallocate( radiance % out clear, stat= alloc status(20)) Deallocate( radiance % total\_out ,stat= alloc\_status(21)) Deallocate( radiance % clear\_out ,stat= alloc\_status(22)) Deallocate(pr\_radcld ,stat= alloc\_status(31)) Deallocate(pr\_trans ,stat= alloc\_status(32)) Deallocate(pr\_emis ,stat= alloc\_status(33)) Deallocate(pr trans lev, stat= alloc status(34))If  $(Any(alloc_status \neq 0))$  Then errorstatus = errorstatus\_fatal Write(errMessage, '( "mem deallocation error")') Call Rttov ErrorReport (errorstatus, errMessage, NameOfRoutine) Stop End If

Call rttov\_dealloc\_coef (errorstatus, coef) If(errorstatus /= errorstatus\_success) Then Write( errMessage, '( "deallocation error")') Call Rttov\_ErrorReport (errorstatus, errMessage, NameOfRoutine) Endif !Close output file Close(IOOUT,iostat=ios) If (ios = 0) Then Write(\*,\*) 'error closing the output file ios= ',ios Stop Endif 1115 Format(3X,10I8) 222 Format(1X,10F8.2) 444 Format(1X,10F8.3) 4444 Format(1X,10F8.4) 4445 Format(1X,I2,10F8.4) 777 Format(1X,'CALCULATED BRIGHTNESS TEMPERATURES: SAT =',I2,& &' ZENITH ANGLE=',F6.2, & &' AZIMUTH ANGLE=',F7.2,' SURFACE TYPE=',I2)

End Program example\_fwd